Manuscript under review for journal Geosci. Commun.

Discussion started: 20 March 2019 © Author(s) 2019. CC BY 4.0 License.





Communicating Complex Forecasts for Enhanced Early Warning in Nepal

Mirianna Budimir^{1*}, Amy Donovan^{2*}, Sarah Brown¹, Puja Shakya³, Dilip Gautam³, Madhab Uprety³, Michael Cranston⁴, Alison Sneddon¹, Paul Smith⁵, Sumit Dugar³.

- ¹ Practical Action Consulting, Practical Action, Rugby, UK
 - ² Department of Geography, University of Cambridge, Cambridge, UK
 - ³ Practical Action Consulting, Practical Action, Kathmandu, Nepal
 - ⁴ RAB Consultants, Perth, UK
 - ⁵ Water Numbers, Lancaster, UK
- 10 Correspondence to: mirianna.budimir@practicalaction.org.uk

Abstract

15

Early warning systems have the potential to save lives and improve resilience. Simple early warning systems rely on real-time data and deterministic models to generate evacuation warnings; these simple deterministic models enable life-saving action, but provide limited lead time for resilience-building early action. More complex early warning systems supported by forecasts, including probabilistic forecasts, can provide additional lead time for preparation. However, barriers and challenges remain in disseminating and communicating these more complex warnings to community members and individuals at risk. Research was undertaken to analyse and understand the current early warning system in Nepal, considering available data and forecasts, information flows, early warning dissemination and decision making for early action. The research reviewed the availability and utilisation of complex forecasts in Nepal, their integration into dissemination (Department of Hydrology and Meteorology (DHM) bulletins and SMS warnings), and decision support tools (Common Alerting Protocols and Standard Operating Procedures), considering their impact on improving early action to increase the resilience of vulnerable communities to flooding.

1.0 Introduction

- Early warning systems (EWS) have the potential to save lives and reduce losses, an important component of resilience. However, barriers still remain in the communication of warnings to community members and at risk individuals. Challenges relating to access, understanding, and capacity to act on information impede preparedness and early action before a flood event (Budimir et al., 2017; Scienseed, 2016; Moser, 2010; Paton, 2008).
- 30 Simple EWS monitor real-time data (e.g. water levels), using a deterministic model to generate simple evacuate / don't evacuate warnings. These simple deterministic models are, however, hard to calibrate – if thresholds are set too low they risk false warnings in scenarios when evacuation might not be needed, and if set too high they risk individuals missing out on timely warning. When based on real-time data, in mountainous catchments prone to fast onset floods, they provide limited early warning lead time, and are not adaptable for individuals with varying 35 perceptions of risk or response capabilities. It is noted that groups with higher prioritisation of risk, often including

Manuscript under review for journal Geosci. Commun.

Discussion started: 20 March 2019 © Author(s) 2019. CC BY 4.0 License.



40

50

55



women and those who are more vulnerable or with dependents, may desire earlier lead time for preparedness and evacuation (Brown et al., 2019).

More complex EWS, supported by multiple forecasts including probabilistic forecasts, can provide additional lead time, allowing community members, responders, and high level decision-makers additional time to prepare in advance of a flood event. However, these advance warnings come with the additional complexity of conveying technical and uncertain probabilistic information to an audience with varying levels of education who are often unaccustomed to information in this form (Budimir et al., 2017; Donovan et al., 2014; Donovan et al., 2015; Doyle et al., 2014; Gigerenzer et al., 2005; Gigerenzer, 2007).

45 **2.0 Literature Review**

Early warning systems are increasingly important in Disaster Risk Reduction (DRR), and are emphasised in the Sendai Framework (2015). There is a substantial literature concerning their use and the communication of warnings and forecasts. This literature review will initially consider the general role and challenges of EWS, before discussing their use in flood risk communication and finally focusing upon the particular challenges in communicating probabilities.

2.1 Early warning systems at a local level

EWS are critical in the management of environmental hazards (Mileti and Sorensen, 1990; Sorensen, 2000). They constitute boundary objects (Star and Griesemer, 1989) that allow the communication of information from scientific models and measurements to stakeholders and community members at risk. Such information may be highly uncertain, but can be critical in saving lives (UNISDR, 2015). EWS have been developed for both natural and anthropogenic hazards, with many countries now having warning systems in place for terrorist incidents, cyberattacks and other complex events as well as for floods, heatwaves and other extreme weather events (Glantz, 2003). Developed nations are typically dependent on multiple systems with varying degrees of complexity. However, in the developing world, there are also significant development challenges that can make uptake of early warnings challenging because people lack the resources to act on received warnings.

The UNISDR has established four key elements of people-centred early warning: risk knowledge; monitoring and warning; dissemination and communication; and response capability (UNISDR, 2006). Across each of these four elements, three cross-cutting issues emerge: training and capacity building, governance, and gender and social inclusion. All actors in the system need to be trained in risk knowledge; to understand the warning and have the capacity to act on it; and to receive the message effectively and promptly from a trusted source. These are challenging requirements that involve the translation and communication of highly technical scientific measurements to community members with varying degrees of literacy, education, and access to and control over resources.

70

Flood EWS (FEWS) are typically highly technical in their design and function, sometimes using large-scale ensemble weather forecast models on top of hydrologic models and area-specific spatial data (Cloke and Pappenberger, 2009). Europe is particularly well developed in water-based hazard warning systems (Alfieri et al.,

Manuscript under review for journal Geosci. Commun.

Discussion started: 20 March 2019 © Author(s) 2019. CC BY 4.0 License.



80

95

100

105

110



2012; Pappenberger et al., 2008), following the Water Framework Directive in 2000 and the Flood Directive in 2007. The European approach incorporates prevention, protection, preparedness, emergency response and recovery and lessons learned. Many European systems are based on numerical weather predictions, and have access to substantial computational power (Alfieri et al., 2012).

In the developing world, there are fewer examples of operational FEWS, and they tend to be less dependent on computing power and are often more people-centred and community managed throughout the development and provision of the warnings. Cools et al. (2016) and (Mustafa et al., 2015) discuss case studies of EWS from Belgium, Egypt, Mali and Pakistan, emphasising the importance and benefits of involving community level actors in the design of the EWS, noting that effective EWS may be very simple.

Writing a review for the World Bank, Rogers and Tsirkunov (2011) emphasise that benefits of early warning systems exceed costs, sometimes by multiples of ten. Fakhruddin et al. (2015) showed that early warnings in Bangladesh played an important role in empowering actors at community level to develop local disaster mitigation plans: access to information can have a role in enabling people to act. They further emphasise the importance of incorporating social information into warnings. In developing contexts efforts are being made in integrating scientific and social information for early warning.

2.2 End-mile communication

Despite increasing research in communicating early warnings, there often remains a gap in reaching the end-mile or most vulnerable (Wilkinson et al., 2015). EWS need to be effective across all four elements, and across diverse communities and needs, and technical or top down approaches need to be careful not to neglect elements of dissemination and communication and response capability. A key challenge for designers of early warning systems has frequently been communication: there is a considerable difference between setting an alert level or triggering a warning, and those at risk being able to take early action (Wachinger et al., 2013). Challenges include access to the information, ability to understand the information, and the ability to take action (Budimir et al., 2017; Scienseed, 2016; Moser, 2010; Paton, 2008).

Credibility or trust in an EWS influences action, so the selection of dissemination channel and format is important (Budimir et al., 2017). Some FEWS focus on communication with stakeholders and particular actors within a community, and with those local intermediaries responsible for ensuring public safety. Other systems issue alerts to the public with varying degrees of automation through different dissemination routes. For example, many hydrological and meteorological services in Europe make their forecasts available online in multiple formats, for examples see Cools et al., 2016, and offer Opt-in alert services using, for example SMS messages. Other systems broadcast to community members via the radio or loudspeakers, and may also be available online (e.g. www.opidin.org for Mali, discussed in Cools et al. (2016)). In all cases, it is important to ensure that the communication of early warnings is consistent with the institutional remits of government bodies within a particular country or province. Thus, while some countries communicate early warnings directly from a scientific

Manuscript under review for journal Geosci. Commun.

Discussion started: 20 March 2019 © Author(s) 2019. CC BY 4.0 License.





institution to the public (e.g. via a meteorological office), others communicate via a civil defence mechanism or a local government office.

When communicating warning or risk information to end users, care must be taken to ensure the message is clear and simple, but without compromising the foundational message (Budimir et al., 2017). While some studies have discussed the particular use of types of visualisation and message (Demeritt et al., 2010; Demeritt et al., 2013; Faulkner et al., 2007; Pappenberger et al., 2013), the vast majority of these studies have been in the developed world and focus on decision-makers at government level, rather than at community level.

120

125

130

135

140

There is a critical step between an individual receiving an early warning and taking early action. It is not the information itself that determines whether an individual acts, but how people interpret it or render it meaningful in their own context (Paton, 2008). In addition, risk information may be understood, but recipients may not take action if they do not believe that action will ameliorate hazard consequences (Paton, 2008). They may also struggle to know what to do if the message does not include instructions.

A common issue with the communication of warnings is the perception by scientists and decision-makers that the public are likely to "panic" or to react in undesirable ways (Schelfaut et al., 2011). Studies suggest, however, that this is not the case and that engagement at community level is vital (Basher, 2006; Cools et al., 2016; Schelfaut et al., 2011).

For the communication of risk to the public, a very large body of literature exists (e.g. see review in Kellens et al. (2013)). Some studies have found that false alarms can be problematic in eroding trust (Donovan et al., 2017; Fakhruddin et al., 2015), but that they are manageable with good communication strategies before the crisis, whilst Mileti and Sorensen label these as "myths" in understandings of early warning (i.e. that people will panic, or perceptions of the impacts of false alarms).

Studies on flood early warning communication have also emphasised the importance of including information about preparedness and mitigation measures that people can take to protect themselves (Thieken et al., 2007), with awareness that different groups of people may have different resources to act. Studies in Europe and USA have discussed the challenge of getting individuals to decide to evacuate based on a warning: people often wait to consult others or to hear an additional message (on the radio or television, for example) before taking action (Parker et al., 2009; (Huang et al., 2016; Lindell, 2013).

145 **2.3 Communicating probability and uncertainty**

A major challenge facing scientists is explaining to non-specialists not only the risks but also the uncertainties surrounding potential changes over the coming days, weeks, years, decades and centuries (Pidgeon and Fischhoff, 2011). Whilst the use of probabilities and uncertainty is a commonly accepted means of communication within the scientific sector, the technical language is often a problem for non-experts (WMO, 2008). Non-experts generally prefer communication formats that use percentages and non-numerical text (e.g. "twice as likely") over

Manuscript under review for journal Geosci. Commun.

Discussion started: 20 March 2019 © Author(s) 2019. CC BY 4.0 License.



155

160

165

170

175

180

185



relative frequency and odds (Morss et al., 2008; Budimir and Brown, 2017). An issue with non-numerical text, however, is that interpretations of the wording can vary considerably (Doyle et al., 2014).

The central reason to communicate uncertainty is to allow end-users to make better informed decisions (WMO, 2008). This is of particular use when there are multiple options of actions to take based on forecasts, and the user wishes to consider the contingencies; people with different levels of risk prioritisation may also want to take different actions at different time-scales based on various factors, such as their individual requirements for preparation time (WMO, 2008). It also helps to manage expectations of users for accurate forecasts (WMO, 2008). Retaining the confidence of the user is critical; surveys show that uncertain information does not undermine people's confidence in the service, but reassures people that they are being treated with honesty (WMO, 2008). This transparency gives confidence that the service provided is scientific, and can be trusted (WMO, 2008).

The communication of probabilistic information has been widely studied, but not specifically in developing world contexts: most studies have taken place in Europe and the USA. Bell and Tobin (2007) discuss the role of the "100-year flood" in risk communication, and conclude that out of four methods that they tested, a map was more effective in generating a willingness to respond than probabilities or frequencies, but they also found that effectiveness in terms of how people understood the risk differed from effectiveness in persuading them to act. They suggest that the inclusion of information about likely levels of damage and other "concrete" information might aid in decision making and taking of early action. This echoes wider research on the communication of probability (Gigerenzer et al., 2005; Gigerenzer, 2007; Keller et al., 2006; Visschers et al., 2009), which suggests that frequencies are more effective communication devices than probabilities, and that linking probabilities to examples of other day-to-day risks (e.g. the risk of injury when crossing the road) can also aid communication.

Visualisation is an approach that has been widely used to aid interpretation of probabilistic and uncertain information. In the context of floods, visualisations may include plots or maps. Studies that have focussed on flood risk mapping have suggested that maps are more useful in visualising risk than statistical formulations such as return frequency graphs (Hagemeier-Klose and Wagner, 2009; Merz et al., 2007). They also suggest that inclusion of likely flood depths and other information that people can imagine is useful. However, an issue with mapping is that it is very challenging to represent uncertainty on a map (Beven et al., 2015).

Some methods have been developed to try to represent uncertainty to stakeholders (Bruen et al., 2010; Demeritt et al., 2010; Demeritt et al., 2013; Faulkner et al., 2007; Pappenberger et al., 2013; Beven et al., 2015). Many of these rely on "spaghetti plots" (the visualisation of multiple routes or outcomes on one graph), which allow visualisation of multiple scenarios. Studies of these visualisations suggest that they can be very useful for elite actors – those who are trained to interpret them – but that scientists have major reservations about their usefulness beyond the scientific community, where the often undocumented assumptions and limitations in their derivation may not be appreciated (Demeritt et al., 2010; Demeritt et al., 2013).

Manuscript under review for journal Geosci. Commun.

Discussion started: 20 March 2019 © Author(s) 2019. CC BY 4.0 License.



190

195

200

210



3.0 Background: Nepal's EWS

Nepal is susceptible to a range of hydro-meteorological and geophysical hazards including floods, landslides, glacial lake outburst floods, and earthquakes. Regular flooding in Nepal results in significant loss of life, property, and livelihoods (NCVST, 2009). Between 1971 and 2016, floods in Nepal caused 4,445 deaths, affected 3.7 million families and caused economic losses of about US\$5.8 billion (MoHA, 2017). Every year, the Terai plains in South Nepal experience flooding, most severely in the monsoon season (June-September). Changing precipitation patterns in recent years have increased the magnitude and frequency of floods in Nepal (MoHA, 2009b).

Nepal has three distinct types of rivers: i) big perennial rivers e.g. the Koshi River, the Narayani River, the Karnali River, and the Mahakali River – these rivers are mostly fed by the glaciers, and snowmelt in the Himalayas and flow down to India through the lower hills and Terai plains of Nepal; ii) perennial rivers fed by rainfall, originating from the middle mountains of Nepal that flow down to the lower plains of Nepal and India - these kinds of rivers flow with very high variation between the dry and rainy seasons; iii) torrents or streams – these rivers originate from the Siwalik hills and are fed by the monsoon rains from June to September, drying up after the rainy season (Bhandari et al, 2018). Monitoring stations are located on the first two types of rivers.

Flash floods in small intermittent streams are becoming an increasing concern in recent years with an increase in occurrence of these destructive flash floods that carry lots of debris, raise river bed levels and breach into settlements (Bhandari et al, 2018). Most of these streams do not currently have government-owned monitoring stations, although there are some initiatives to set up community-managed monitoring stations on these streams (e.g. International Centre for Integrated Mountain Development (ICIMOD) and Mercy Corps).

Nepal's EWS has developed from a simple 'watch and warn' approach (e.g. using raised towers, sirens, and traffic light signals), to an automated telemetry system (Fig. 2) which gives from as little as 30 minutes to as many as six hours warning, depending on distance from the gauge reader (Gurung, 2016).

3.1 Established EWS

A telemetry-based early warning system is the main EWS in operation, based on real-time monitoring of water level and rainfall at the upstream catchment of flood prone areas (Fig.2). This simple EWS provides a short lead time of 30 minutes to six hours based on the travel time of the flood wave from the monitoring station to the location of villages and community members. These monitoring stations are located on main rivers (Fig.1). If the river level passes the threshold of danger level upstream, the DHM alerts national and district authorities, chairs of Local and Community Disaster Management Committees (LDMCs/CDMCs), and task force leaders.

The basic EWS relies on real-time monitoring of river data, through a combination of manual river gauge reading and automated river gauges. Redundancy has been an important element of the EWS, ensuring that if one channel for river monitoring (or dissemination) fails, there are other options (ISET et al., 2015). When water levels upstream exceed pre-determined danger thresholds, a warning is triggered, which is communicated through a variety of top down and bottom up mechanisms (Fig. 2 and Fig 6). Digital and top down communication includes

Manuscript under review for journal Geosci. Commun.

Discussion started: 20 March 2019 © Author(s) 2019. CC BY 4.0 License.



230

235

245

250



digital display boards in district authority buildings, internet based alerts and updates, and automatically triggered alarms at sub-national government, each of which triggers pre-determined dissemination and response protocols. Bottom up community led dissemination includes telephone based dissemination from gauge readers to local community responders, triggering in person and community level alarms and alerts, e.g. via loud speaker (Gurung, 2016; Smith et al., 2017).

Nepal has a variety of community-managed early warning systems, depending largely on manual gauge readers. ICIMOD, Mercy Corps, Practical Action, and other NGOs have helped install monitoring instrumentation in basins not (yet) covered by the national monitoring network, including in some of the small flash flood-prone basins like Ratu Khola. At community level, volunteer gauge readers ("caretakers") monitor river levels, passing manual readings to the DHM and local community members. These systems provide varying lead times of warning (one to six hours), with three levels: be careful; warning; danger.

NGOs including Practical Action, Lutheran World Relief, Mercy Corps, Plan Nepal, Care Nepal, ICIMOD and Oxfam have helped build community response capability for Early Warning and Early Action across several river basins in Nepal. They have worked with communities to establish EWS task forces at community level, set up local disaster management institutions, and undertake evacuation drills, practicing response to early warnings (Smith et al., 2017).

These warnings are issued by the DHM Flood Forecasting Section of the Nepal DHM, is the government agency formally mandated to issue early warnings (a team of about five people as of the 2017 monsoon).

The Flood Forecasting Section of the DHM has an openly accessible website (www.hydrology.gov.np) containing real-time river and rainfall gauge data and flood forecasts, showing which river levels are rising or falling, and what their current warning level is (below warning, above warning, above danger level). A toll free helpline (1155) is available for anyone to call to the DHM to ask for updates or information on flood risk. However, this number is not advertised widely due to limited capacity to deal with incoming queries. The number goes directly to two mobile phones owned by DHM and is answered by the small DHM team.

255 **3.2 Recent innovations**

In recent years, the EWS in Nepal has undergone rapid development, with a range of innovative pilots introduced in the 2016, 2017 and 2018 monsoons (Fig.3). These new initiatives have brought: a) innovations in forecasting; b) innovations in dissemination; and c) innovations in response capability (decision making and pre-event plans).

Many of these innovations have aimed to increase the lead time of early warnings, aiming to improve early action and reduce avoidable losses. For high level decision makers such as the DHM and responders, increased lead time enables earlier warning and better preparedness for response. At community level, increased lead time enables more time for evacuation and protection of property and livelihoods, particularly important in cases where warnings are issued when people are working in the field, or during the night (Gurung, 2016). A gender dimension

Manuscript under review for journal Geosci. Commun.

Discussion started: 20 March 2019 © Author(s) 2019. CC BY 4.0 License.



270

275

280

290

295

300



is noted in Nepal, with vulnerable groups, often including women, expressing a desire for increased early warning lead time (Brown et al., 2019).

3.2.1 Innovations in forecasting

Global and regional Hydrological and Meteorological forecasts: Improvements in global and regional forecasting (both hydrological and meteorological) have increased the amount of information available for EWS in Nepal. The DHM has been piloting application of a range of forecasts to enhance Flood Early Warning in Nepal. These include the Global Flood Awareness System (GloFAS) developed by the European Commission and the European Centre for Medium-Range Weather Forecasts (ECMWF) which provides a ten-day rainfall forecast and a 15-day streamflow prediction (Fig. 4). The Regional Integrated Multi-Hazard Early Warning System (RIMES) for Asia and Africa provides three-day rainfall forecasts and three-day streamflow forecasts for three basins in Nepal updated daily (Fig. 4). The DHM is also in the process of developing their own three day meteorological forecast.

Low data probabilistic flood forecasting (Flood4T): The DHM has been piloting a low data probabilistic approach to flood forecasting in partnership with Practical Action, Lancaster University, waternumbers and Zurich Insurance (Fig. 5). This has now been rolled out across major and minor river basins in Nepal, extending available lead time by up to an additional five hours. These increased lead times for early warning and early action can be critical in fast flowing mountainous rivers (Smith et al. 2017).

3.2.2 Innovations in dissemination

In recent years, the DHM has been piloting an expanded range of methods for centralised top down dissemination of Early Warning including bulletins and mass SMS message dissemination to the general public.

A daily bulletin (see Appendix) containing text-based information on flood hazards, highlighting river basins and districts at high risk of flooding, is produced in Nepali and sent via email to selected national, sub-national and district level stakeholders (Fig.6). These stakeholders include the Minister of water resources, energy and irrigation, Nepal police, National Emergency Operation Centre (NEOC), DHM regional and basin offices, Joint Secretary of Ministry of Home Affairs (MOHA), Director General of DHM, ICIMOD, Practical Action, Nepal Red Cross Society (NRCS), World Food Programme, Lutheran World Relief, United Nations Development Programme, Society of Hydrologist and Meteorologist, Water and Energy Commission Secretariat, Department For International Development, and to personnel in the flood forecasting section of the DHM. Since 2017, the bulletin is also being shared through the DHM website (www.hydrology.gov.np), Twitter (Nepal Flood Alert) and Facebook (Nepal Flood Alert).

Flood-prone areas across Nepal have been divided into 42 polygons (spatial units). When an area is at risk of flooding, the DHM is able to send targeted mass SMS messages via telecom providers to the mobile phones within that polygon (Fig.6). These alerts are simple: 'be alert'; 'prepare to evacuate'; 'evacuate now'. These warning messages are currently based on the simple real-time water level monitoring-based EWS (with relatively low lead times - see previous section). There is currently no standardised language for the SMS message; messages can be

Manuscript under review for journal Geosci. Commun.

Discussion started: 20 March 2019 © Author(s) 2019. CC BY 4.0 License.





in Nepali, English, or Romanised Nepali. Each SMS (as of the 2017 monsoon) is written by the DHM Flood Forecasting Section manually and sent to telecom providers to send out SMS push messages.

305 3.2.3 Innovations in Response capability (decision making and pre-event plans)

In the past couple of years the EW system in Nepal has evolved to better support pre-event decision making and planning, helping decision makers understand and act upon more sophisticated and complex forecasts through decision support tools, including Standard Operating Procedures and Common Alert Protocols.

Standard Operating Procedures: Standard Operating Procedures (SOPs) outline preparedness and early action protocols in response to weather and flood forecasts to help decision makers improve early action, protecting lives and livelihoods and reducing the human and economic costs of post disaster response (IFRC, 2016). With support from the German Federal Foreign Office, the World Food Program (WFP) in Nepal is piloting Forecast Based Flood Preparedness (FBFP) in six districts of the mid- and far-western Terai in collaboration and partnership with the DHM, the NEOC, Practical Action and ICIMOD (Uprety et al., 2018). In 2017, the FBFP pilot developed SOPs, working collaboratively with a range of stakeholders (humanitarian responders, the DHM and community members). The SOPs were selected to correspond to a range of forecasts at different temporal stages in the lead up to a flood event, identifying thresholds and triggers for specific early actions to be assigned to specific actors in a responsibility matrix. These SOPs were implemented in six flood prone districts of West Nepal during the 2017 monsoon.

Common Alerting Protocols: Prior to 2018, messaging for DHM bulletins and SMS alerts were crafted individually, as needed, by staff in the Flood Forecasting Section of the DHM. In late 2017, Common Alerting Protocols (CAPs) were developed, defining options for the content and phrasing of bulletins and SMS alerts. These CAPs were piloted in the 2018 monsoon.

As the availability of more complex forecasts increases, a question mark remains on the extent to which it would be appropriate to communicate uncertainty, or probability, to non-technical community level actors, an issue to be further explored in Nepal.

330 4.0 Methodology

325

Research was undertaken after the 2017 monsoon to analyse how the early warning systems in Nepal operate, how well they incorporate complex forecasts, which stakeholders have access to (and understanding of) complex forecasts, and whether incorporation of more sophisticated forecasts (and uncertainties) enables improved early warning and early action.

335 **4.1 Ethics**

This study is based on key informant interviews (KIIs), a workshop held in Kathmandu, and a community questionnaire. This research involved community members, government officials, and representatives of non-governmental and civil society organisations. All participants were asked for their consent to participate in the research. Data was anonymised (community members) and pseudonymised (high-level or key informant

Manuscript under review for journal Geosci. Commun.

Discussion started: 20 March 2019 © Author(s) 2019. CC BY 4.0 License.



345

350

365

370

375



40 stakeholders) and handled under the General Data Protection Regulation 2018. An ethical review was carried out for this research at King's College London.

4.2 National-level stakeholders

Semi-structured interviews were held with 11 national key stakeholders (six men, five women) from six organisations who disseminate or receive early warning information from the DHM. The interviews were framed around their experiences during the 2016/2017 monsoons to gauge their understanding of the early warning information, if and how they used the information, what decisions were made based on the information, and whether they communicated the information further. In particular, questions were aimed at how recent progressions in the EWS had affected their understanding and ability to make decisions, including the piloting of the Flood4T probabilistic forecasts and SOPs. Feedback on successful progress and remaining challenges were gathered. Information on what additional facilitation/processes would be needed to communicate probabilistic information to community level effectively was also investigated. Sampling was purposive: interviewees were selected because of their role.

A national level workshop was held with 25 key stakeholders from 12 organisations, including the DHM, on the EWS and probabilistic communication in January 2018. The workshop was aimed at identifying any lessons learned or best practices for communicating forecast uncertainty in order to help share the gathered evidence to improve forecasting and EWS in the future. Reflections and discussion points were recorded and later analysed.

4.3 Key informant interviews at district level

360 Semi-structured interviews with seven key stakeholders in Nepal were conducted in the Bardiya District in Western Nepal. The interviews were held with NGOs, DEOCs and district DHM officers who receive DHM issued warnings or information. Again, the sampling was purposive. Interview data were coded thematically for analysis using simple codes. The KIIs covered responses to specific types of warning information, and also discussed the informants' perceptions of community awareness.

Respondents were from the local DHM office (1) DEOCs (2) and local NGOs (4). All of them were male, and all had been working in their current sector for more than a year: two for five to 15 years and two for more than 15 years. Their education levels varied from College level to Masters' level, and they ranged in age from 20 to 60.

4.4 Community level

Qualitative and quantitative questionnaires were collected using random sampling from 127 individuals at community level in East (Jhapa District), West (Bardiya and Kailali Districts) and Central (Nawalparasi District) Nepal. The questionnaires were designed to gather information on each participant's understanding of early warning messages and probabilistic information. The data were analysed using standard statistical tests. They were initially tested for normality using the Kolmogorov-Smirnov test. Most of the data were not normally distributed, and so non-parametric tests were used in the analysis. For categorical data, the chi-square test was used to test for differences by group. Ordinal and scalar data was analysed using the Mann-Whitney U test for

Manuscript under review for journal Geosci. Commun.

Discussion started: 20 March 2019 © Author(s) 2019. CC BY 4.0 License.





differences between two groups, and the Kruskal-Wallis H non-parametric analysis of difference for more than two groups. Correlations were assessed using Spearman's correlation coefficient.

380 At community level there were 22 respondents in the Central region, 21 in the Western region and 84 in the Eastern region. The gender breakdown is not significantly different between the regions (χ² not significant), and 92 of the 127 interviewees were women. The age distribution in the Western region is skewed towards younger ages (21-30) while the other two regions both have modal values in the range 31-40. Most respondents live in *Kutcha* (temporary mud) housing. In the Central region, thee respondents were in *Pucca* (brick and cement) housing, and in the Eastern region, 24 were in *Pucca* housing. There were also small variations in household size between regions, with smaller households in the Central region than in the other two regions. Over the whole dataset, there was a normal distribution with a mode at five to seven household members. Over the whole dataset, 74% of respondents were members of community groups. Just over half (53%) said that the male head of household migrates for work, and of these, 90% migrate outside of Nepal.

390

In total, 94% of community level respondents either owned a mobile phone themselves (54%) or had one in their household (47% of the latter said their spouses owned a phone). Disability affected 21% of respondents. Education levels within the households were relatively low, with only 20% having education beyond secondary school, and 34% having only primary school education.

5.0 Results

5.1 Findings relating to national level stakeholders

5.1.1 Complex forecasts

At national level there was strong support for the overall availability of flood forecast information, and a willingness to work with the DHM to improve it.

400

405

Representatives from the DHM described the tools that are being developed using both global (GloFAS) and regional (RIMES) systems, with catchment-based approaches. They also noted that numerical weather prediction based on global data is weak – it does not accurately predict the location or magnitude of the rainfall or river levels. NGO representatives were also sceptical about the magnitude of the predictions. Members of the local DHM office were not entirely sure how to use these tools, and would value training in this.

National stakeholders wanted the forecast to be categorised by impact –using probabilistic forecasts to provide warnings about impacts on livelihoods and assets and for preparedness, and deterministic forecasts to drive evacuation plans (except for in flash floods, where probabilistic forecasts are useful because they give more lead

410 time

5.1.2 Enhanced dissemination: DHM Bulletin

The DHM 24-hour forecast bulletin was widely regarded by other national stakeholders as important – and there were comments that it should be available at both district and community levels (via radio) as well as among

Manuscript under review for journal Geosci. Commun.

Discussion started: 20 March 2019 © Author(s) 2019. CC BY 4.0 License.



420



existing recipients, and broadcasts increased to hourly intervals. In particular, the flood risk matrix and likelihoods

(Fig.7) had significant potential, particularly if they are developed as part of a "risk-based approach"

(Representative, UNDP).

Another suggestion involved including spatial information in the bulletin – again with a caveat about understanding of this information (which is backed up in the literature – e.g. Haynes et al., 2007). Various types of information that could be included were suggested (e.g. probability of ranges, percentage changes of event occurring, small area forecasts).

UNDP also made the point that historical data – particularly observational data – would be useful and would enable the development of decision-support tools, which are currently lacking. Some of this might be complicated by institutional staff turnover and capacity at the DHM in general. However, the DHM were praised for their use of social media.

National stakeholders also suggested that using colour codes and ranges of probabilities might simplify the forecast (see Fig.7). They were aware of various tools in the public domain, but felt that these are not adequately advertised: "NWP three-day forecast is out in the public domain; but few know how to get this" (Representative, LWR).

5.1.3 Communicating uncertainty to a High-Level Audience

The national stakeholders identified a number of high level audiences who would benefit from extending the Bulletin to include uncertainty information, including the hydro-meteorological community and government agencies (at various levels and in various fields). NGOs would also value this information, as would businesses. National stakeholders suggested that the uncertainty could be communicated via spatial and temporal risk maps and using a simple matrix. It would be useful to have numerical values of both probabilities and uncertainties, as well as the area affected, at an hourly scale.

440 5.1.4 Communicating uncertainty in the forecasts to the public

While communication to the public was supported, particularly to inform particular industries, there were a wide range of opinions amongst national stakeholders on the suitability of different kinds of information for public consumption. These largely reflected different views about the education level that people have (or could be given via outreach campaigns). In general, the stakeholders felt that a major campaign of engagement with community members would be needed to help people both understand the information and act on it – again, the issue of acting on warnings was emphasised.

The national stakeholders were generally unsure about the ability of the public to understand probabilistic forecasts. They suggested that perhaps the system could be supplemented by voice messages that give probabilities, but were concerned about these being misinterpreted if trialled too soon.

445

Manuscript under review for journal Geosci. Commun.

Discussion started: 20 March 2019 © Author(s) 2019. CC BY 4.0 License.





There were differences of opinion too amongst national stakeholders on whether or not certain groups should receive the uncertainty information. Some respondents did not think that the media or the community should be informed, while others felt that, with education, they could be.

455

470

"Communicate forecast uncertainty only if you can convince; then otherwise it is better not to communicate as it will lead to a false message" (Forecaster, DHM).

This quotation betrays a lack of confidence in the reliability of weather and flood forecasts and subsequent concern
460 about false alarms and the breakdown of trust.

A representative from the Army made the interesting point that government information (i.e. from an "official" source) may be viewed as more reliable and perhaps therefore more likely to be acted upon locally:

"Need to provide information to local level as a forecast as early as possible; need to use latest technology tool from government level, because government information is more reliable for local community." (Representative, Nepal Army)

This point was backed up by LWR in the stakeholder interviews: information from the government is viewed as genuine. This could be important in thinking about integration with community-managed EWS. Furthermore, some stakeholders were concerned that DHM were too conservative in their attitude to communicating with community members – particularly that they were reluctant to communicate uncertainties.

In general, the national workshops suggested that community members should be reached by SMS only for high probability events, with messages in local languages. Simple or interactive voice messages would be useful, to support information available on websites, TV and radio. This multi-media approach is likely to maximise the reach of the message. There was a major emphasis on training for community members so that they know what the messages mean and how they should respond to them.

480 5.1.5 Understanding community members

Throughout the national stakeholder interviews and workshop, there were various assumptions about how people view the risk:

"Vulnerable (people) only believe what they see - we need to educate them." (LWR)

485

"It is difficult for them (public) to decide based on probabilistic information, we need to be more specific." (DHM)

"People don't have an idea of uncertainty; we have to train people (what actions to take) under certain range of certainties." (UNWFP)

Manuscript under review for journal Geosci. Commun.

Discussion started: 20 March 2019 © Author(s) 2019. CC BY 4.0 License.





"There is a difficulty in using technical jargon; the citizen does not get this, and we cannot translate." (BBC Media Action)

Overall, these quotations and other comments in the dataset suggest a widespread concern among national stakeholders for training and education on several topics. One of these topics would be appreciating uncertainty and probability, and perhaps linking this directly to what actions should be taken at different levels of uncertainty or risk. Another would be emphasising that the forecasts go beyond experience or measurement and give scenarios about the future, so they should not wait until they can see physical evidence of their accuracy. From these statements, too, it is evident that this "education" should not be top-down, but must involve listening to and working with the community members and intermediaries to translate information — which would also help the producers of information to move beyond technical jargon.

"You have to be very honest and promote discussion in the community, to help them prepare themselves."
(Representative, BBC Media Action)

505

515

520

525

495

500

5.1.6 Common Alert Protocols

National stakeholders also emphasised the need for a common alerting protocol (CAP). This would provide consistency in terminology or colour codes for the warning and for communicating uncertainty.

5.2 Findings relating to sub-national stakeholders

510 5.2.1 Complex forecasts at sub-national level

Respondents at district level were all familiar with GloFAS probabilistic rainfall forecasts, but do not currently receive them. Three out of the seven access the forecasts via the website. They struggle to understand the colour coding system, and one noted that they have issues with the geographical focus. Two mentioned understanding probabilities as an issue. Three of them mentioned using the forecasts to find out where it will rain. They felt it could be made more useful for them, and felt that the resolution was not very good for small-scale use. They also felt that it should be in Nepali. There was a strong call for training in how to use the information. None of the respondents had used the forecasts for making decisions.

District level respondents rated their understanding between three (two respondents) and seven out of ten. There was a reasonable positive correlation here with level of education, though with only seven interviews this should be viewed with caution ($R^2 = 0.7$).

Respondents at district level noted that they had seen GloFAS probabilistic flood warnings, but had not been receiving it. Most of them could find it on the website, but they struggled to understand it. Two noted specifically that they found return periods hard to understand, and another two listed the figures in their entirety: "We are not technical people, so all of it". Two did state that looking at the probability of floods was useful, and they appreciated the map format. Five felt it could be made more useful, and one that it might be able to be made more

Manuscript under review for journal Geosci. Commun.

Discussion started: 20 March 2019 © Author(s) 2019. CC BY 4.0 License.





useful. None of them used the information in making decisions. They had been told about the forecasts in the SOP workshops, but they would like training in its use.

530

The self-assessment of understanding produced some interesting results for this set of figures. The assessment correlated negatively with age – the younger respondents at district level found it easier to understand ($R^2 = 0.5$). Here, the highest rating was six out of ten, with the other six respondents scoring their understanding two to four out of ten.

535

540

545

All the respondents at district level were familiar with the RIMES three-day rainfall forecasts, and six of them regularly receive it by email. They suggested that the colour bar could be improved and extended for extreme values. Two also mentioned that the resolution was poor, and one stated that real time information is more useful. One also mentioned that it would be helpful if it was in Nepali time rather than Coordinated Universal Time. In general, they use the map to identify high intensity rainfall areas, but would like it to be improved – both by improving the scale and by issuing it three-hourly rather than 24-hourly. The spatial scale was the most emphasised issue with the forecast, although a need for training was also mentioned.

Four respondents at district level noted that they use this information frequently in decision-making, and the other three use it "sometimes". They use it to warn stakeholders in the affected areas that there may be heavy rain in the next few days. Two also warn community members where they judge it appropriate. If they detect heavy, intense rainfall in their region, then they would take action. Two specifically noted that they would use this alongside the DHM Bulletin, because this information is only a forecast. Another noted, "We just share based upon our interpretation but don't know if it's right or wrong" (local NGO).

550

555

560

All the respondents at district level rated their understanding of the RIMES forecasts at six or more, suggesting a reasonable level of confidence in using the information. There were no patterns with the demographic variables.

Five respondents at district level had seen information on short-term probabilistic early warning before (on a website), and two receive it regularly, but none use it for decision-making. They find the uncertainty band difficult to understand. They use it to assess what will happen in the next three to five hours in relation to what has recently happened.

The respondents at district level mentioned that it would help to have some textual explanation of the figure – perhaps some simplified text. One mentioned that this was too technical for community use, and another stated that DHM prefers to use this information internally. Understanding was rated at five (three respondents) and seven (one respondent – the most educated) out of ten.

5.2.2 Role of DHM bulletin

565 ICIMOD (a regional NGO) mentioned that their community-managed EWS also share the DHM bulletin with some of their caretakers, which adds to community knowledge.

Manuscript under review for journal Geosci. Commun.

Discussion started: 20 March 2019 © Author(s) 2019. CC BY 4.0 License.





At district level, six of the respondents receive the bulletin twice daily during the monsoon, and the seventh used the DHM website instead of the bulletin. They only experienced difficulties accessing the bulletin when an internet outage occurred. All except one use this information to make decisions, and two specified that this would involve communicating with local offices. Most of them used the Bulletin to identify rainfall and river information in real time, particularly looking for rivers in their vicinity – so looking for spatial features in the data. One commented that they struggled to find the spatial information easily, and others mentioned that some quantitative rainfall data would be useful. They were uncertain about how to interpret "low, medium and high" levels of rainfall, and suggested that rough ranges for these categories should be given. One said:

"We do not know the contribution of rainfall to river water, how much it rains and when river rises, it's all based upon judgement. We need scientific information in easy accessible format to understand this such that we know what is happening upstream and link to downstream." (Local NGO)

580

585

590

575

570

When taking decisions, the respondents at district level stated that they use the Bulletin to look at how much rainfall there is, either using thresholds or looking at the general pattern over their particular area. They find the Bulletin a significant aid in the decision-making process, and communicate it widely when their thresholds are reached, telling their respondents (other stakeholder or the public, depending on circumstances) the status of the rainfall and rivers. Four of them mentioned simplifying the information for the community level, and they use a full range of communication methods between them (social media, email, SMS, telephone).

In seeking to improve the Bulletin, respondents at district level would like infographics and 24-hour spatial and temporal information. They would also like better spatialized forecasts for local areas with more specificity – for example, by district rather than just "East, West, Central" – and indications of whether rivers are rising or falling, preferably at basin level and also for the flash-flood areas. All of the respondents were keen to work with the DHM to improve the Bulletin and its communication. Two of them emphasised the importance of national-level DHM working with the local-level DHM offices.

In self-assessing their understanding of the Bulletin, most respondents at district level said that they had a reasonable understanding (six or seven out of ten). One said eight out of ten and another nine out of ten. There were no obvious patterns here (in relation to demographics of the respondents).

5.2.3 Standard Operating Procedures

The SOPs were trialled in the 2017 monsoon season for the first time. Only two respondents at district level had used the SOPs to take action in advance of and in response to a flood. Prior to the introduction of SOPs, six respondents reported they used DHM Bulletins, and four used both DHM and RIMES for early preparedness actions and emergency response. However, these actions were not as intensive and elaborative as those defined in the piloted SOPs.

605

Manuscript under review for journal Geosci. Commun.

Discussion started: 20 March 2019 © Author(s) 2019. CC BY 4.0 License.



610

615

620

625

635

640



The district stakeholders are now accessing more forecast information from different sources since the introduction of SOPs, but they still regard the DHM bulletin as the most authentic one for informing action.

Respondents at district level commented that they struggle to make the forecasts actionable, and some also struggled with probability. Two of them noted that the responsibility matrix is particularly useful. They use the documents particularly to find out who is responsible for what, but also noted that the procedures are evolving and long, and hard to get used to. They would like the SOPs to be adaptive, and short. It would also be useful to empower the local actors, such as local NGOs, CBOs, village committees, and households, to take action: this issue was raised several times because there was a feeling that local actors lack the resources to use the SOPs effectively.

Two respondents at district level said that they sometimes use the SOPs in decision-making, but that they need more time to better understand the SOPs. One said it has been integrated into their (District Preparedness and Response Plans) DPRP. The respondents generally felt that the SOPs need more time to be properly understood and integrated. One suggested that the thresholds should be changed, based on the 2017 experience – this fits with the need to make the SOPs adaptive to circumstances. They also suggested, again, the need for training in understanding the forecasts, and emphasised that accurate forecasts would be useful:

"DHM needs to provide regular forecasts with longer lead time and accuracy but we need training to understand probabilities and uncertainties" (district level NGO)

There was also emphasis on the need for time for community members to get sensitised to this information:

"Yes we can use it but people won't evacuate three days earlier. For them it must be raining and river water must enter their community; only then will they evacuate. So SOP is good but change in thinking of people will take time." (DEOC/local NGO)

This last point is interesting: it suggests that the long-term mentality of flood risk management in Nepal is reactive and focussed on real-time event evolution. The availability of forecasts is relatively new, and incorporating this information in local actions will take a culture shift.

Understanding of the SOPs was rated between four and six out of ten (five respondents assessed their understanding as six, and the others five and four). This perhaps represents the novelty of the concept, the length of the document and the fact that it is still evolving – all factors mentioned by respondents.

There was also a comment that the available information is not problematic in itself, but the "flow of information" (for example, in the 2017 Monsoon) was unreliable in spite of piloted SOPs.

Manuscript under review for journal Geosci. Commun.

Discussion started: 20 March 2019 © Author(s) 2019. CC BY 4.0 License.



650

660

665

670

675



5.2.4 Communicating uncertainty in the forecasts to the public

Stakeholders representing NGOs had different views regarding the communication of uncertainty to the public, and were more in favour of this approach.

"Please provide efficient, understandable and accurate information of flood and rainfall (during peak monsoon) to the community through electronic media (especially radio) on very regular (3 hourly intervals) of time." (Representative, Lutheran World Relief)

"User-specific information; multiple channels of communication need to be deployed; people centric." (Representative, ICIMOD)

Forecast uncertainties message should be communicated through different media along with forecast information, but it should be in easily understandable term/words/languages to everybody. (Representative, UN WFP)

This suggests, perhaps, that NGO practitioners were particularly interested in empowering the public to understand the forecasts:

"Use maximum number of available options to make forecast information and to educate all stakeholders and recipients; Use risk matrix approach to communicate the uncertainties." (Representative, Practical Action)

"For effective response, the forecast uncertainties should be communicated giving the probabilistic figure (in % uncertainty) but together with this information, the community members should be given awareness programmes to act/react to this information in an understandable way and timely manner." (Representative, ICIMOD)

However, the stakeholder interviews also cautioned against excessive communication of uncertainty as well. Representatives from ICIMOD, for example, suggested that "Communicating uncertainties is not necessarily important and useful at the community level". They also suggested that perhaps probabilities are better than actual levels, expressing some scepticism with the quality of predictions from GloFAS. This balance issue between communicating uncertainty and the fear of false alarms or misunderstandings is consistent with the anxieties of scientists in other related fields, where uncertainty is sometimes perceived as undermining science (Eiser et al., 2012).

Another important point was that, as well as giving information about probabilities, information about actions to be taken is important:

"While issuing flood forecast, it is better to issue forecast water level along with uncertainty range and action to 680 be taken considering the flood level and its uncertainty." (Representative, PAC)

The BBC Media Action team emphasised that they could aid the communication of flood warnings more widely, and that a key aspect of this could be provision of a "dashboard" of material ready for communication. This would

Manuscript under review for journal Geosci. Commun.

Discussion started: 20 March 2019 © Author(s) 2019. CC BY 4.0 License.





link to the CAPs being developed for piloting in the 2018 monsoon, and alerts could be sent to journalists with

adequate lead time. They also emphasised that the information should be "factual, i.e. what you can do, what is
the best shelter, what elevation you can go to."

5.3 Findings relating to community level stakeholders

5.3.1 Community access to and understanding of SMS early warnings

690 Community level respondents were asked if they had seen the SMS text message warnings before – 33% had done, most of them directly (note that 56% did not answer this question). Of those who were asked (N=46), 40% found the SMS very hard to understand, and 57% rated their understanding as five out of ten or less. However, 30% thought it was very easy to understand.

Lutheran World Relief mentioned relying on DHM's SMS system, but noted that there are some issues with the reliability of the mobile phones in practice.

Looking in more detail at the dataset, some patterns emerge.

The community level respondents who were members of community groups were more likely to have seen the warning ($\chi^2 = 10.6$, p<0.01). People from the Dalit ethnic group and associated lower socio-economic status were much less likely to have received it at all.

Men were significantly more likely to understand the message well (U=99.5, p<0.01). Older people were significantly less likely to understand the message well (ρ = -0.34, p<0.05).

In general, most community level respondents would like the information to be presented differently (52%), and 61% would prefer an in-person warning. A further 17% would have liked a voice message. This is consistent with low levels of literacy and a strongly cohesive community in which the personal source of communication is important.

5.3.2 Community responses to SMS early warning

Community level respondents were also asked about their likely actions on receiving a SMS push warning notification message. Figure 8 shows that while most would evacuate, a significant number would not. Indeed, when asked for the likelihood of taking these actions, 46% said that they would be very unlikely to act, and only 21% said that they would be very likely to act. When probed further, 56% said that it would be very hard for them to act. Several reasons were given for this, the most prominent being illiteracy (27%) and difficulty making decisions (16%).

There were significant differences by region in whether or not people were willing and able to act on receiving an SMS. People in the Eastern region were significantly less likely to act (H=11.4, p<0.01) and felt that it would be harder to act (H=17.3, p<0.001). There was also some variability in ability to act that could be explained by

705

710

Manuscript under review for journal Geosci. Commun.

Discussion started: 20 March 2019 © Author(s) 2019. CC BY 4.0 License.





ethnicity, with Dalit and Janajati ethnic groups particularly unlikely to be able to act (H=12.3, p<0.05). Older people were less likely to act (rho=-0.23, p<0.05) and less able to act (rho=-0.35, p<0.001).

Finally, both Central and Western regions would prefer the information to be presented differently and in voice message format, while more people in the East were happy with the format, but those who sought improvements tended to favour in-person warning.

6.0 Discussion

6.1 Nepal's EWS: gaps and challenges

Recent developments in weather and flood forecasting have increased the availability of information relevant to flood early warning in Nepal. However, whilst the quantity and quality of information has increased, it is apparent that not all stakeholders are aware of, have access to, understand or act on this information. This section will review the Nepal EWS in terms of the four core and three cross-cutting elements of an EWS.

6.1.1 Risk Knowledge and Monitoring and Warning

In terms of risk knowledge and monitoring and warning, challenges remain related to: i) improving forecasting accuracy, ii) improving monitoring, iii) improving lead time, and iv) introducing impact based forecasts.

There needs to be improvements in the spatial resolution and magnitude accuracy of both meteorological and hydrological forecasts in order to be able improve early warning and early action.

740

EWS accuracy in smaller rivers is constrained by a lack of monitoring stations on intermittent smaller rivers. Community members based on those rivers are therefore not able to take early actions to save lives and livelihoods. Challenges relate to a lack of monitoring stations, a lack of investment in monitoring infrastructure, and a lack of maintenance of instrumentation purchased by multiple actors for multiple short-term projects.

745

750

Innovations such as low data probabilistic forecasting (Flood4T) offer an opportunity to increase early warning lead time beyond the timeframe permitted through warning systems based on real time monitoring of water levels upstream. Flood events in 2013 and 2014 have shown that the available lead time provided by water level monitoring based systems is just enough to save lives but not livelihoods (Smith et al., 2017; Zurich 2015), undermining development gains and reinforcing vulnerability to the impacts of flooding. In order to increase lead time, saving lives and livelihoods, more sophisticated forecasts like Flood4T need to be integrated into Forecast Based Early Action.

Whilst there is interest in impact based forecasting from decision-makers, this is not currently in place in Nepal.

755 **6.1.2 Dissemination and Communication**

Dissemination and communication challenges relate to: i) communicating complex forecasts to intermediaries and decision maker at national and sub-national level, ii) communicating more complex information to community

Manuscript under review for journal Geosci. Commun.

Discussion started: 20 March 2019 © Author(s) 2019. CC BY 4.0 License.





level, and iii) ensuring a bottom-up needs-based approach to ensuring the information communicated meets the needs of diverse user groups.

760 6.1.2.1 National and sub-national decision makers

Most of the district level actors make their decisions on the basis of the DHM Bulletin, sometimes also informed by RIMES. DHM is understandably reluctant and cautious about providing any additional information due to the lack of confidence in the reliability of weather and flood forecasts and subsequent concern about false alarms and the breakdown of trust – an issue frequently encountered in decision-making under uncertainty (Eiser et al., 2012).

There is a balance that needs to be struck between the demand for more information from sub-national government authorities and NGOs, and the accuracy and reliability of forecast information and associated uncertainty in current forecast capacity. Communicating the uncertainty within forecasts is a key issue which will require careful thought and consideration in terms of what, how, and who to communicate it to including best practice such as communicating flood impacts and likelihood through a risk matrix.

770

775

The bulletin provided by DHM is the main source of information for most district level decision makers. This existing source of information currently has fairly high levels of trust from the recipients; however, the content could be improved to make it easier to understand and use to make decisions. Decision makers at national and local level would like to have baseline rainfall for their specific basins so that they can compare this with real-time data. There was also a demand for greater spatial and temporal resolution. This suggests further engagement is needed around the limitations of forecasts and scientific capability. The stakeholders interviewed are very keen to work with DHM on improving the processes within the EWS. This would be an important step as it will involve knowledge exchange in both directions.

The KIIs suggest that if probabilistic forecasts are communicated to stakeholders, they should also have some training on these data, and an accompanying textual summary of the forecast to aid their interpretation. In general, they embrace quantitative forecasts (rather than vague qualitative ones). In the future, it would be advantageous to advance the forecasts to include impact-based forecasting to aid decision making. However, this will require more investment to implement.

785

790

The DHM daily bulletin needs to be improved, standardised, tested and tailored with end-users, providing more visual and easy to understand information. A decision making tool that combines all available data into one online platform to be condensed into the bulletin and uses a simple risk matrix to visualise risk could be a good next step. This bulletin information and decision making tool could be easily integrated with SOPs so that actions are already decided before an alert is issued. Community members themselves need to be engaged and involved in the development of these systems – this has been shown to improve uptake and ability to act (Fakhruddin et al., 2015; Macherera and Chimbari 2016).

6.1.2.1 Community level

At community level, relatively few people were able to understand the SMS warnings effectively. This requires further improvement and tailoring of information, particularly for all receivers to address challenges such as literacy levels, language barriers, and access to mobile SMS. These issues are not, however, purely down to the

Manuscript under review for journal Geosci. Commun.

Discussion started: 20 March 2019 © Author(s) 2019. CC BY 4.0 License.





specific issue of flood warnings, but are much wider development issues in Nepal, and reinforce the need for development work to improve literacy and income generation in these regions. The fact that many respondents felt unable to act on the information suggests that social empowerment is relatively low in these areas. This may be exacerbated by the extensive economic migration of the male members of the households, which decreases family cohesion and creates challenges for those left behind.

There were some suggestions to provide voice messaging/radio access to warning information and some participants suggested using a colour coding system. Whilst a voice messaging system would address literacy and language challenges, the advocacy work to enable this through telecom providers and the funding/capacity of the central government to set this system up is unlikely to be an achievable goal in the short term. However, in the mean-time, there is potential to use radio shows to: provide longer term information on flooding/preparedness; provide longer lead forecast information specific to local areas; and provide advice on actions to take based on forecast/impact-based forecast information.

810

815

820

800

805

There was significant discussion on whether to communicate complex probabilistic forecast information to community level. Data suggests that it should be communicated to allow longer lead time for preparation of community members at risk to save lives and livelihoods. However, this type of information would require training and better tailoring of information for the end users, taking into consideration issues around access, literacy and language. There also remains a question as to what lead time of probabilistic information is communicated to community level (eight hours, 24 hours, three days, and ten days) and how to deal with associated increasing uncertainty in forecasts as the lead time increases. DHM were very conservative in their attitude to communicating to community level, particularly around communicating uncertainty information. This is an important point: trust goes both ways (Donovan et al., 2014) and communication problems may arise if scientists and decision-makers are unwilling to trust community members. The main solution here is for those in positions of authority to engage with and listen to those at community level (Pidgeon and Fischhoff, 2011).

6.1.2.1 User-driven communication

Producers and users should engage in a closer and more effective two-way interaction, in order to ensure producers understand the needs, capabilities, and challenges of key users, including vulnerable groups with least access to national stakeholders. As Nepal governance frameworks and structures evolve, community oriented organisations supporting the EWS (including NGOs like Practical Action) can help ensure mechanisms are in place to ensure the needs of the most vulnerable are being centred in decisions on what warning messages to produce and disseminate. Feedback mechanisms are important to ensuring the dissemination and communication approach evolves over time, aligning with the information needs of diverse groups.

830

835

825

The recent advancement into using social media to communicate forecast and warning information also requires more careful tailoring of the information before releasing to the public. The current system duplicates technical bulletin information and posts it to Twitter and Facebook. Instead, the language, content and type of information could be tailored for example, providing in lay person terminology and maps with simpler risk matrixes. Again, these could be developed in collaboration with those at community level.

Manuscript under review for journal Geosci. Commun.

Discussion started: 20 March 2019 © Author(s) 2019. CC BY 4.0 License.



840

845

850

855

860



6.1.3 Response Capability

Ensuring uptake and action based on forecast and warning information is essential to reach the last mile of the EWS. Response capability is critical in ensuring improved forecasts and early warnings result in improved action. In this area challenges remain in terms of: i) decision support protocols in response to enhanced forecasts at national and sub-national decision maker level; and ii) effective decision support protocols (and practice thereof) in response to enhanced forecasts at community level.

Current initiatives such as the SOPs can be used to link warnings to actions, but are still in the piloting stage. As the SOPs for forecast based flood preparedness are currently being operationalised, there were varying levels of familiarity with them among stakeholders interviewed. As of the 2017 monsoon, the SOPs were developed to district level and need further development to be actionable at municipal or community level. SOPs at sub-national and community level need to be developed such that local actors can own them and operationalize them within the local context. Merely integrating SOPs into the DPRP as an Annex is not adding value. In Phase 2 of the WFP Forecast Based Flood Preparedness project, there are plans to align them and make them contingent within the main body of DPRP. There are also plans to conduct training on forecasts and EWS, where DRR focal persons of districts and flood prone municipalities for 19 Terai districts will be trained on how these globally and regionally available forecasts can be accessed, understood and interpreted.

Community members are only just becoming familiar with SMS alerts (which have been piloted for two monsoons in some areas). Tailoring ongoing engagement with community members to increase familiarity, alongside radio programmes, could help to raise awareness and understanding of the system. Workshops to develop agreed appropriate responses to various warning messages before the monsoon, and training and evacuation drills to practice those responses, will be useful methods to ensure uptake and embed appropriate action based on warnings at community level.

Common alerting protocols have been developed and were piloted in the 2018 monsoon, with a particular focus on the phrasing of the early warning SMS message. A continual feedback loop with community members receiving the warning information via SMS after each monsoon should be maintained to ensure the information is accessible, understandable, and used.

865 6.1.4 Cross cutting elements of EWS (Capacity building, Governance, Gender and Social Inclusion)

As the central body responsible for flood early warning, the DHM has access to, awareness of, and the technical level of training to understand all available information. They are the main funnel and source of information for most national and local decision makers, providing daily bulletins and sending out warnings.

One of the main barriers and challenges to developments and improvements of forecast information and the EWS in Nepal is the lack of capacity of the DHM. In 2017, the DHM flood forecasting department consisted of four people in the central office. The capacity of DHM to generate location specific reliable forecast information and warnings in order to more effectively operationalize SOPs is still low. The capacity of district and local stakeholders to understand forecast information and probabilities also needs to be developed through various

Manuscript under review for journal Geosci. Commun.

Discussion started: 20 March 2019 © Author(s) 2019. CC BY 4.0 License.





training and capacity building activities – their anxieties about understanding this information is consistent with other studies on probabilistic reasoning (Doyle et al, 2014). However, people are open to receiving this information if they can understand it (Fakhruddin et al., 2015).

There are many technical actors supporting the DHM on the EWS at the national scale (e.g. RIMES, ICIMOD, UNDP, PA, MC, WFP, LWR, World Bank), and at the international scale (e.g. UK Met, ECMWF, IMD). The recent rapid developments in Nepal's EWS has been the result of multiple ongoing pilots and initiatives to improve the system from both a top down and bottom up approach. Going forward, these initiatives need to be capitalised on and brought together in a more holistic way to build on existing initiatives, avoid duplication of efforts, and ensure sustainability and ownership by the community.

885

890

895

900

905

880

There have been recent changes in the governance structure in Nepal, affecting the DRR and response responsibilities within the country. As of the 2018 monsoon, most of the local government and municipal levels have yet to form operation centres for disaster management, thereby impeding the formal flow of forecast information from DHM through to municipal authorities. When local emergency operation centres for disaster management form, they will likely improve the flow of forecast information through to community level. This will help to operationalize early actions protocol at field level.

The reorganisation of the DRR governance structure in 2017 raises questions as to how the federal-municipal government roles and responsibilities will affect the EWS and sharing of information. Going forward, the municipal government authorities will have greater say in disseminating information to community level. If this is the case, coordination between federal and municipal authorities will be key, and provision of understandable flood forecast information for municipalities to act upon will be essential. The new government structure could provide an entry point going forward to take stock and develop a step-by-step integrated plan to improve the EWS over a longer timescale, bringing together supporting organisations and institutions to work together, and tailoring information for the municipality to act on.

Findings from a recent study into Gender and EWS underscored the importance of a gender transformative approach to the ability of an EWS to function effectively to the last mile (Brown et al., 2019). As steps are taken to translate enhanced forecasts into enhanced EW/EA, concerted effort is needed to ensure the EWS delivers for women and other marginalised groups, and that communities are not viewed as a homogenous stakeholder but that the diversity of needs, capacities, priorities and challenges within communities are recognised and responded to in EWS delivery.

7.0 Conclusions

People in Nepal are threatened by a number of hazards including floods. Simple EWS have delivered significant gains, but are based upon simple forecasts with limited accuracy, limited coverage, and low lead times for response; this is an issue that particularly affects vulnerable and marginalised groups, including women and children. In the past few years Nepal has started to pilot a range of innovations to improve forecasting, dissemination, communication, and decision making, aimed at improved early action (and reducing avoidable

Manuscript under review for journal Geosci. Commun.

Discussion started: 20 March 2019 © Author(s) 2019. CC BY 4.0 License.



915

920



losses). These innovations offer significant opportunities, but simultaneously pose challenges on how complex forecasts can be understood, accessed, and acted upon by diverse actors. As Nepal continues to advice in hydrometeorological forecasting capabilities, improving spatial and temporal accuracy of forecasts, efforts are simultaneously needed to ensure these forecasts are effectively translated (both into Nepali and into accessible terminology) and disseminated. Questions remain on the extent to which uncertainty can and should be communicated to community level. Nepal has a lot of experience to share, and is well positioned to learn from countries with more experience in, the use of decision support tools, for example. Further efforts are needed to put local and community needs at the centre of the EWS, including the needs of those with least power and voice. Two-way collaboration between hydro-meteorological and intermediary actors, and active involvement of users including women and other vulnerable groups, is vital in developing an EWS which builds resilience.

925 Appendix

Author contribution

Conceptualization and methodology M.B; formal analysis, A.D.; data collection, P.S., M.U., S.D., D.G., and 930 M.C.; writing—original draft preparation, M.B. and A.D.; writing—significant contribution to paper, S.B.; review and editing, all authors.

Competing interests

The authors declare that they have no conflict of interest.

Acknowledgements

935 We would like to thank Z Zurich Foundation for funding provided as part of the Zurich Flood Resilience Alliance; the enumerators and Practical Action Nepal staff who collected the data at community level and the key informant interviews at sub-national level.

References

- Alfieri, L., Salamon, P., Pappenberger, F., Wetterhall, F. and Thielen, J.: Operational early warning systems for water-related hazards in Europe. Environ. Sci. Policy, 21, 35-49, https://doi.org/10.1016/j.envsci.2012.01.008, 2012.
 - Basher, R.: Global early warning systems for natural hazards: systematic and people-centred, Philos. Trans. A Math. Phys. Eng. Sci., 364(1845), 2167-2182, https://doi:10.1098/rsta.2006.1819, 2006.
 - Bell, H.M. and Tobin, G.A.: Efficient and effective? The 100-year flood in the communication and perception of flood risk, Environ. Hazards, 7(4), 302-311, https://doi.org/10.1016/j.envhaz.2007.08.004, 2007.
 - Beven, K., Lamb, R., Leedal, D., and Hunter, N.: Communicating uncertainty in flood inundation mapping: a case study, Int. J. River Basin Manag., 13:3, 285-295, https://doi.org/10.1080/15715124.2014.917318, 2015.
 - Bhandari, D., Uprety, M., Ghimire, G., Kumal, B., Pokharel L., Khadka P.: Nepal flood 2017: Wake up call for effective preparedness and response, Practical Action, Rugby, UK, 5 pp., 2018.
- 950 Brown, S., Budimir, M., Sneddon, A., Lau, D., Shakya, P., and Crawford, S.: Gender Transformative Early Warning Systems: Experience from Nepal and Peru, Practical Action, Rugby, UK, pp. 21, 2019.
 - Bruen, M., Krahe, P., Zappa, M., Olsson, J., Vehvilainen, B., Kok, K. and Daamen, K.: Visualizing flood forecasting uncertainty: some current European EPS platforms—COST731 working group 3, Atmos. Sci. Lett., 11(2), 92-99, https://doi.org/10.1002/asl.258, 2010.

Manuscript under review for journal Geosci. Commun.

Discussion started: 20 March 2019 © Author(s) 2019. CC BY 4.0 License.





- 955 Budimir, M., and Brown, S.: Communicating extreme weather event attribution: Research from India and Kenya: Full report, Practical Action Consulting, Rugby, UK, 16-76 pp., 2017.
 - Budimir, M., Brown, S., and Dugar, S.: Communicating risk information and early warnings: bridging the gap between science and practice, Youth Science-Policy Interface Publication: Special Edition. Disaster Risk Reduction: a road of opportunities, 13-18, https://www.preventionweb.net/go/53923, 2017.
- 960 Cloke, H. and Pappenberger, F.: Ensemble flood forecasting: a review, J. Hydrol., 375(3-4), 613-626, https://doi.org/10.1016/j.jhydrol.2009.06.005, 2009.
 - Cools, J., Innocenti, D. and O'Brien, S.: Lessons from flood early warning systems, Environ. Sci. Pol., 58, 117-122, https://doi.org/10.1016/j.envsci.2016.01.006, 2016.
- Demeritt, D., Cloke, H., Pappenberger, F., Thielen, J., Bartholmes, J. and Ramos, M.-H.: Ensemble predictions and perceptions of risk, uncertainty, and error in flood forecasting, Environ. Hazards, 7(2), 115-127, https://doi.org/10.1016/j.envhaz.2007.05.001, 2007.
 - Demeritt, D., Nobert, S., Cloke, H. and Pappenberger, F.: Challenges in communicating and using ensembles in operational flood forecasting, Meteorol. Appl., 17(2), 209-222, https://doi.org/10.1002/met.194, 2010.
- Demeritt, D., Nobert, S., Cloke, H.L. and Pappenberger, F.: The European Flood Alert System and the communication, perception, and use of ensemble predictions for operational flood risk management, Hydrolog. Process., 27(1), 147-157, https://doi.org/10.1002/hyp.9419, 2013.
 - Donovan, A., Eiser, J.R. and Sparks, R.S.J.: Scientists' views about lay perceptions of volcanic hazard and risk. J. Appl. Volcan., 3(1), 1, https://doi.org/10.1186/s13617-014-0015-5, 2014.
- Donovan, A., Eiser, J.R. and Sparks, R.S.J.: Expert opinion and probabilistic volcanic risk assessment, J. Risk Res., 20(6), 693-710, https://doi.org/10.1080/13669877.2015.1115425, 2015.
 - Donovan, A., Suppasri, A., Kuri, M. and Torayashiki, T.: The complex consequences of volcanic warnings: Trust, risk perception and experiences of businesses near Mount Zao following the 2015 unrest period, Int. J. Disaster Risk Reduct, 27, 57-67, https://doi.org/10.1016/j.ijdrr.2017.09.023, 2017.
- Doyle, E.E., McClure, J., Johnston, D.M. and Paton, D.: Communicating likelihoods and probabilities in forecasts of volcanic eruptions, J. Volcanol. Geoth. Res., 272, 1-15, https://doi.org/10.1016/j.jvolgeores.2013.12.006, 2014.
 - Eiser, J.R., Bostrom, A., Burton, I., Johnston, D.M., McClure, J., Paton, D., Van Der Pligt, J. and White, M.P.: Risk interpretation and action: A conceptual framework for responses to natural hazards, Int. J. Disaster Risk Reduct., 1, 5-16, https://doi.org/10.1016/j.ijdrr.2012.05.002, 2012.
- 985 Fakhruddin, S., Kawasaki, A. and Babel, M.S.: Community responses to flood early warning system: Case study in Kaijuri Union, Bangladesh, Int. J. Disaster Risk Reduct., 14, 323-331, https://doi.org/10.1016/j.ijdrr.2015.08.004, 2015.
 - Faulkner, H., Parker, D., Green, C. and Beven, K.: Developing a translational discourse to communicate uncertainty in flood risk between science and the practitioner, Ambio, 36(8), 692-704, https://doi.org/10.1579/0044-7447(2007)36[692:DATDTC]2.0.CO;2, 2007.
 - Gigerenzer, G., Hertwig, R., Broek, E.V.D., Fasolo, B. and Katsikopoulos, K.V.: 'A 30% chance of rain tomorrow': How does the public understand probabilistic weather forecasts?, Risk Anal., 25(3), 623-629, https://doi.org/10.1111/j.1539-6924.2005.00608.x, 2005.
- Gigerenzer G, Gaissmaier W, Kurz-Milcke E, Schwartz LM, Woloshin S.: Helping doctors and patients make sense of health statistics, Psychol. Sci. Publ. Interest, 8(2), 53-96, https://doi.org/10.1111/j.1539-6053.2008.00033.x, 2007.
 - Glantz, M.H.: Usable Science 8: Early Warning Systems: Do's and Don'ts, The National Center for Atmospheric Research, Boulder, Colorado USA, pp. 20-23, 2003.
- Hagemeier-Klose, M. and Wagner, K.: Evaluation of flood hazard maps in print and web mapping services as information tools in flood risk communication, Nat. Hazards Earth Syst. Sci., 9(2), 563-574, https://doi.org/10.5194/nhess-9-563-2009, 2009.
 - Haynes, K., Barclay, J. and Pidgeon, N.: Volcanic hazard communication using maps: An evaluation of their effectiveness, Bull. Volcanol., 70(2), 123-138, https://doi.org/10.1007/s00445-007-0124-7 2007.
 - IFRC: Manual for forecast based financing: Standard Operating Procedures for
- 1005 Forecast-Based Financing. International Federation of the Red Cross, http://www.climatecentre.org/downloads/files/06_Standard_Operating_Procedures_For_Forecast_Base d_Financing.pdf, last access 20 November 2018, 2016.
 - ISET, ISET-N, Practical Action and Zurich, Urgent case for recovery: what we can learn from the August 2014 Karnali River floods in Nepal?, Zurich, Switzerland, pp. 31, 2015.
- Huang, S.-K., Lindell, M.K. and Prater, C.S.: Who leaves and who stays? A review and statistical meta-analysis of hurricane evacuation studies, Environ. Behav, 48(8), 991-1029, https://doi.org/10.1177/0013916515578485, 2016.
 - Kellens, W., Terpstra, T. and De Maeyer, P.: Perception and communication of flood risks: a systematic review of empirical research, Risk Anal., 33(1), 24-49, https://doi.org/10.1111/j.1539-6924.2012.01844.x, 2013.

Manuscript under review for journal Geosci. Commun.

Discussion started: 20 March 2019 © Author(s) 2019. CC BY 4.0 License.



1025

1045

1050



- 1015 Keller, C., Siegrist, M. and Gutscher, H.: The role of the affect and availability heuristics in risk communication, Risk Anal., 26(3): 631-639, https://doi.org/10.1111/j.1539-6924.2006.00773.x, 2006.
 - Lindell, M.: North American cities at risk: Household responses to environmental hazards, in: Cities at Risk: Living with Perils in the 21st Century, edited by: Joffe, H., Rossetto, T., and Adams, J., Springer, Dordrecht, Netherlands, 109-130, https://doi.org/10.1007/978-94-007-6184-1, 2013.
- Macherera, M. and Chimbari, M.J.: A review of studies on community based early warning systems, Jàmbá: J. Disaster Risk Stud., 8(1), 1-11, https://doi.org/10.4102/jamba.v8i1.206, 2016.
 - Merz, B., Thieken, A. and Gocht, M.: Flood risk mapping at the local scale: concepts and challenges, in: Flood risk management in Europe: Innovation in Policy and Practice, edited by: Begum, S., Stive, M. J. F., and Hall, J. W., Springer, Dordrecht, Netherlands, 231-251, https://doi.org/10.1007/978-1-4020-4200-3_13, 2007
 - Mileti, D.S. and Sorensen, J.H.: Communication of emergency public warnings: A social science perspective and state-of-the-art assessment, Oak Ridge National Lab., TN (USA), 71-83 pp., 1990.
 - MoHA: Nepal Disaster Report 2009, Government of Nepal, Ministry of Home Affairs, Nepal, 2009.
 - MoHA: Nepal Disaster Report 2017, Government of Nepal, Ministry of Home Affairs, Nepal, 2017.
- Morss, R.E., Demuth, J.L., and Lazo, J.K.: Communicating uncertainty in weather forecasts: a survey of the U.S. public, Weather Forecast., 23, 974-991, https://doi.org/10.1175/2008WAF2007088.1, 2008.
 - Moser, S.C.: Communicating climate change: history, challenges, processes and future directions, WIREs Clim Change, 1, 31-53, https://doi.org/10.1002/wcc.11, 2010.
- Mustafa, D., Gioli, G., Qazi, S., Waraich, R., Rehman, A. and Zahoor, R.: Gendering flood early warning systems:

 1035 the case of Pakistan, Environ. Hazards, 14(4), 312-328, https://doi.org/10.1080/17477891.2015.1075859, 2015.
 - NCVST (Nepal Climate Vulnerability Study Team), Vulnerability through the Eyes of Vulnerable: Climate Change Induced Uncertainties and Nepal's Development Predicaments, Nepal Climate Vulnerability Study Team, ISET-International, Kathmandu, Nepal, 9-30 pp., 2009.
- 1040 Pappenberger, F., Bartholmes, J., Thielen, J., Cloke, H.L., Buizza, R. and de Roo, A.: New dimensions in early flood warning across the globe using grand-ensemble weather predictions, Geophys. Res. Lett., 35(10), L10404, https://doi.org/10.1029/2008GL033837, 2008.
 - Pappenberger, F., Stephens, E., Thielen, J., Salamon, P., Demeritt, D., Andel, S.J., Wetterhall, F. and Alfieri, L.: Visualizing probabilistic flood forecast information: expert preferences and perceptions of best practice in uncertainty communication, Hydrolog. Process., 27(1): 132-146, https://doi.org/10.1002/hyp.9253, 2013.
 - Paton, D.: Risk communication and natural hazard mitigation: how trust influences its effectiveness, Int. J. Global Environ. Issues, 8(1) 2-16, https://doi.org/10.1504/IJGENVI.2008.017256, 2008.
 - Parker, D.J., Priest, S.J. and Tapsell, S.M.: Understanding and enhancing the public's behavioural response to flood warning information, Meteorol. Appl., 16(1), 103-114, https://doi.org/10.1002/met.119, 2009.
 - Pidgeon, N. and Fischhoff, B.: The role of social and decision sciences in communicating uncertain climate risks, Nat. Clim. Change, 1(1), 35-41, https://doi.org/10.1038/nclimate1080, 2011.
 - Pilling, C., Dodds, V., Cranston, M., Price, M., Harrison, T., and How, A: Flood Forecasting A National Overview for Great Britain, in: Flood Forecasting: A Global Perspective, edited by Adams, T. and Pagano, T., Elsevier, 201-247, https://doi.org/10.1016/B978-0-12-801884-2.09993-X, London, UK, 2016.
 - Practical Action, Flood Early Warning Systems in Practice: experiences of Nepal, Practical Action, Kathmandu, Nepal, 2016.
- Rogers, D. and Tsirkunov, V.: Costs and benefits of early warning systems: Global Assessment Report, World Bank, 1-16 pp., 2011.
 - Schelfaut, K., Pannemans, B., Van der Craats, I., Krywkow, J., Mysiak, J. and Cools, J.: Bringing flood resilience into practice: the FREEMAN project, Environ. Sci. Pol., 14(7), 825-833, https://doi.org/10.1016/j.envsci.2011.02.009, 2011.
- Scienseed, Communicating climate change and biodiversity to policy makers, Bern Convention (Council of Europe), Madrid, Spain, 2 22 pp., 2016.
 - Smith, P.J., Brown, S. and Dugar, S.: Community-based early warning systems for flood risk mitigation in Nepal, Nat. Hazards Earth Syst. Sci., 17(3), 423 437, https://doi.org/10.5194/nhess-17-423-2017, 2017.
 - Sorensen, J.H.: Hazard Warning Systems: Review of 20 Years of Progress, Nat. Hazards Rev., 1(2), 119-125, https://doi.org/10.1061/(ASCE)1527-6988(2000)1:2(119), 2000.
- Star, S.L. and Griesemer, J.R.: Institutional Ecology, 'Translations' and Boundary Objects: Amateurs and Professionals in Berkeley's Museum of Vertebrate Zoology, 1907-39, Soc. Stud. Sci., 19(3), 387-420, https://doi.org/10.1177/030631289019003001, 1989.

Manuscript under review for journal Geosci. Commun.

Discussion started: 20 March 2019 © Author(s) 2019. CC BY 4.0 License.



1075



- Thieken, A.H., Kreibich, H., Müller, M. and Merz, B.: Coping with floods: preparedness, response and recovery of flood-affected residents in Germany in 2002, Hydrolog. Sci. J., 52(5), 1016-1037, https://doi.org/10.1623/hysj.52.5.1016, 2007.
 - Thompson, M.A., Lindsay, J.M. and Gaillard, J.-C.: The influence of probabilistic volcanic hazard map properties on hazard communication, J. Appl. Volcan., 4(1), 6, https://doi.org/10.1186/s13617-015-0023-0, 2015.
 - Tversky, A. and Kahneman, D.: Judgment under Uncertainty: Heuristics and Biases, Science, 185(4157), 1124-1131, http://www.jstor.org/stable/1738360, 1974.
- Tversky, A., and Kahneman, D.: Evidential impact of base rates, in: Judgment under Uncertainty: Heuristics and Biases edited by Kahneman, D., Slovic, P. and Tversky, A., Cambridge University Press, Cambridge, UK, 153-160, doi:10.1017/CBO9780511809477.011, 1982.
 - Tversky, A. and Kahneman, D.: Extensional versus intuitive reasoning: The conjunction fallacy in probability judgment, Psychol. Rev., 90(4), 293 315, http://dx.doi.org/10.1037/0033-295X.90.4.293, 1983.
- 1085 UNISDR, Developing Early Warning Systems: A Checklist, available at http://www.unisdr.org/2006/ppew/inforesources/ewc3/checklist/English.pdf, last access 12 November 2018, 2006.
 - UNISDR, Global Assessmetn of Risk 2015, available at https://www.preventionweb.net/english/hyogo/gar/2015/en/home/index.html, last access 12 November 2018, 2015.
- 1090 Uprety, M., Gautam, D., Shakya, P., Dugar, S., Neupane, S., Kanel, D., Kshetri, M., Kharbuja, R., Parajuli, B., Sharma, R., and Acharya, S.: Moving towards Forecast Based Flood Preparedness in Nepal: Linking Science of Predictions to Preparedness Actions, EGU General Assembly, Vienna, Austria, April 2018, EGU2018-7393, 2018.
- Visschers, V.H., Meertens, R.M., Passchier, W.W. and De Vries, N.N.: Probability information in risk communication: a review of the research literature, Risk Anal, 29(2), 267-287, https://doi.org/10.1111/j.1539-6924.2008.01137.x, 2009.
 - Wachinger, G., Renn, O., Begg, C. and Kuhlicke, C.: The risk perception paradox—implications for governance and communication of natural hazards, Risk Anal., 33(6), 1049-1065, https://doi.org./10.1111/j.1539-6924.2012.01942.x, 2013.
- Webster, P.J., Jian, J., Hopson, T.M., Hoyos, C.D., Agudelo, P.A., Chang, H.-R., Curry, J.A., Grossman, R.L., Palmer, T.N. and Subbiah, A.: Extended-range probabilistic forecasts of Ganges and Brahmaputra floods in Bangladesh, Bull. Am. Meteorol. Soc., 91(11), 1493-1514, https://doi.org/10.1175/2010BAMS2911.1, 2010.

Geosci. Commun. Discuss., https://doi.org/10.5194/gc-2019-3 Manuscript under review for journal Geosci. Commun.

Discussion started: 20 March 2019 © Author(s) 2019. CC BY 4.0 License.





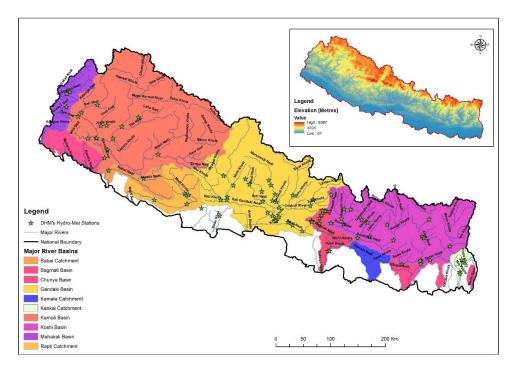


Figure 1. Map of Nepal showing main rivers, locations of DHM-owned river gauges, and river catchments.

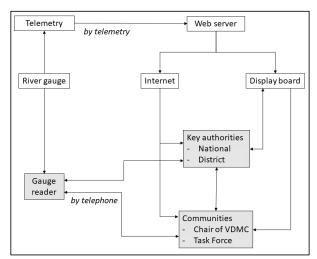


Figure 2. Risk information communication including telemetry system and actors (in grey) (from Gurung, 2016)

Geosci. Commun. Discuss., https://doi.org/10.5194/gc-2019-3 Manuscript under review for journal Geosci. Commun.

Discussion started: 20 March 2019 © Author(s) 2019. CC BY 4.0 License.





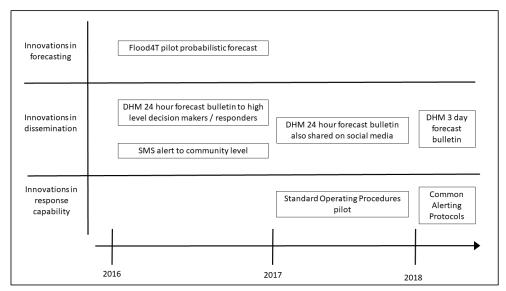


Figure 3. Timeline of recent developments and innovations in Nepal's EWS.

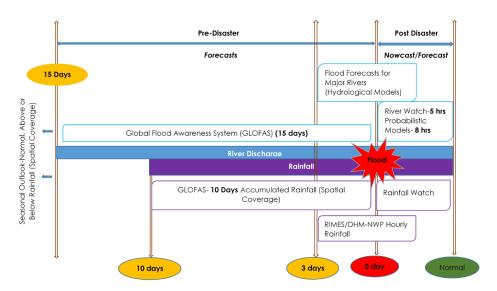


Figure 4. Diagram of lead time of forecasts in Nepal. Pre-flood event forecasts provide 15 day, 10 day and 3 day forecasts, with shorter term river level forecasts providing 5-8 hours of early warning.

30

Manuscript under review for journal Geosci. Commun.

Discussion started: 20 March 2019 © Author(s) 2019. CC BY 4.0 License.





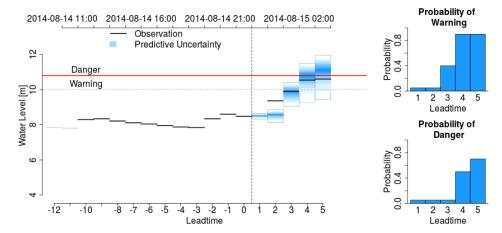


Figure 5. Flood4T enhanced probabilistic flood forecast issued at 23:00 (local time) 14 August 2014. The left graph shows predictions of future water level (blue) for the next 5 hours (observed levels at each time are shown in black).

Graphs on the right show the probability of crossing the respective warning levels in the next 5 hours. Source (Smith et al., 2017)

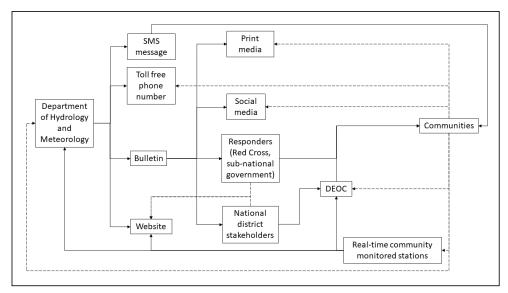


Figure 6. Flows of forecast and early warning information in Nepal as of 2017 monsoon. Solid lines indicate actively 'pushed' information; dashed lines indicate accessible 'pulled' information.

31

Geosci. Commun. Discuss., https://doi.org/10.5194/gc-2019-3 Manuscript under review for journal Geosci. Commun.

Discussion started: 20 March 2019

© Author(s) 2019. CC BY 4.0 License.





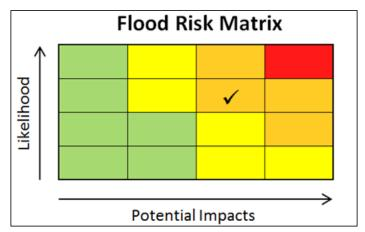


Figure 7. The flood risk matrix that is used across England, Scotland, and Wales to communicate the likelihood and potential impacts of flooding. Likelihood is categorised as very low, low, medium or high, while potential impacts are classed as minimal, minor, significant or severe. Overall risk is designated as very low (green), low (yellow), medium (orange) or high (red) based on the confluence of likelihood and impact. Source: Pilling et al., 2016.

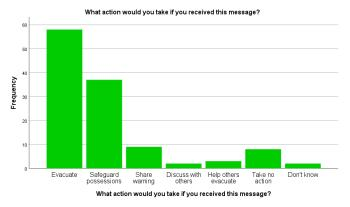


Figure 8. Actions that community-level respondents would take on receiving an SMS

32