



The Rock Garden: a preliminary assessment of how campus-based field skills training impacts student confidence in real-world fieldwork

Thomas W. Wong Hearing^{1,2}, Stijn Dewaele¹, Stijn Albers¹, Julie De Weirdt¹, and Marc De Batist¹

¹Department of Geology, Campus Sterre (building S8), Ghent University, Krijgslaan 281, 9000 Ghent, Belgium ²School of Geography, Geology and the Environment, University of Leicester, University Road, Leicester, LE1 7RH, UK

Correspondence: Thomas W. Wong Hearing (twonghearing@gmail.com) and Marc De Batist (marc.debatist@ugent.be)

Received: 18 April 2023 – Discussion started: 3 May 2023 Revised: 28 November 2023 – Accepted: 6 December 2023 – Published: 30 January 2024

Abstract. The Rock Garden is a new on-campus field skills training resource at Ghent University that was developed to increase the accessibility of geological field skills training and to provide students with more opportunities for such training. Developing specific field skills is integral to geoscience education and is typically concentrated into wholeday or longer field courses. These field courses have exceptional educational value, as they draw together multiple strands of classroom theory and practical laboratory learning. However, field courses are expensive and time-intensive to run, and they can present physical, financial, and cultural barriers to accessing geoscience education. Moreover, the relative infrequency of field courses over a degree programme means that key skills go unused for long intervals and that students can lose confidence in their application of these skills. To tackle the inaccessibility of field skills training, made more pronounced in light of the COVID-19 pandemic, we built the Rock Garden: an artificial geological mapping training area that emulates a real-world mapping exercise in Belgium. We have integrated the Rock Garden into our geological mapping training courses and have used it to partially mitigate the disadvantages related to COVID-19 travel restrictions. Using the Rock Garden as a refresher exercise before a real-world geological mapping exercise increased students' confidence in their field skills, and students whose education was disrupted by the COVID-19 pandemic produced work of a similar quality to students from pre-pandemic cohorts. Developing a campus-based resource makes field training locally accessible, giving students more opportunities to practise their field skills and, consequently, more confidence in their abilities.

1 Introduction

Fieldwork has been considered an essential component of geoscience education since the beginning of formal geoscience teaching over 150 years ago (Butler, 2008; Chiarella and Vurro, 2020; Lawrence and Dowey, 2022; Whitmeyer et al., 2009). Until recently, the Geological Society of London required up to 37 and 60 field days for the accreditation of "Geoscience" and "Geology" undergraduate degrees, respectively (Geological Society Regulation R/FP/8; Giles et al., 2020), although these requirements were removed in a July 2023 update. In the USA, field camps are compulsory for many geology degree majors (e.g. Abeyta et al., 2021), and "general field methods" rank as the fourth most commonly required courses in geology degrees (Klyce and Ryker, 2022). Field training is typically delivered as wholeday or longer residential field courses, as universities are, unfortunately, rarely sited on the geology to be studied. These intensive field courses have exceptional educational value, drawing together myriad strands of classroom theory and practical laboratory learning in the dynamic environment of student-led discovery in tackling real-world geoscience questions (e.g. Butler, 2008; Waldron et al., 2016). Although many graduates who remain within the geosciences, including those in academia, will go on to long and distinguished careers that do not involve any fieldwork for themselves, they will be working with data gathered in the field. As well as providing training in field data collection methods, field courses are also useful for teaching the fundamental limitations of field data, such as uncertainty about the regional applicability of local measurements, the exact stratigraphic precision of geochemical samples, or the reasonableness of interpolating between outcrops. Understanding the practical aspects of field data collection is important for anyone who works with data collected in the field, and this includes most geoscientists.

Long, typically residential, field courses are financially costly and time-consuming to organise and run, and they exert additional pressures on teaching staff (Tucker and Horton, 2019). Consequently, field training is typically delivered in intensive but infrequent bursts throughout a degree programme. From a student perspective, the infrequency of field courses means that key skills may go unused for long periods and that students can lose confidence in their field skills between courses. More fundamentally, intensive and especially long residential field courses can raise multiple barriers to accessing geoscience degree programmes (e.g. Giles et al., 2020; Tucker et al., 2022). These barriers include physical and mental accessibility concerns (e.g. Atchison and Libarkin, 2016; Chiarella and Vurro, 2020; Greene et al., 2021; Lawrence and Dowey, 2022; Stokes et al., 2019); caring responsibilities, which may make it difficult or impossible to stay away from home (e.g. Butler, 2008; Giles et al., 2020; Lawrence and Dowey, 2022; Cox et al., 2024); financial barriers, from direct course and equipment costs to indirect costs due to being away from home and work (Abeyta et al., 2021); and racial, social, and cultural barriers, with respect to both student perceptions of the social environments of fieldwork and risks to staff and student safety (e.g. Anadu et al., 2020; Demery and Pipkin, 2021; Lawrence and Dowey, 2022; Mackay and Bishop, 2022).

Making field courses more locally accessible can mitigate some of these structural barriers to field skills training as well as giving students more opportunities for regular field skills practice. This "skills over hills" approach emphasises the training of key techniques rather than requiring travel to a specific geological site (Lawrence and Dowey, 2022, p. 55). At Ghent University, we identified a need for more opportunities for field skills training before 2020, and the need to be able to provide fieldwork training locally came into sharper focus when travel restrictions were introduced in response to the global COVID-19 pandemic. Some educators responded to this by setting up impressive virtual field courses (e.g. Gregory et al., 2022; Peace et al., 2021; Rader et al., 2021; Senger et al., 2021; Whitmeyer and Dordevic, 2020). Virtual field courses are a valuable and viable alternative to traditional field courses, bringing specific field areas to students at home or in the classroom (Bond and Cawood, 2021). However, there are limits to the practical experience that students can gain from digital field courses (Butler, 2008), and we adopted an additional approach to mitigating the impact of travel restrictions at Ghent University based on the need to provide long-term increased access to practical field skills training. We decided to bring the geology onto campus, creating an artificial field course with real rocks - a "Rock Garden" model.

The primary aim of the Rock Garden project is to increase the accessibility of key geological field skills training at Ghent University as well as to provide more opportunities for such training. In this study, we introduce the Rock Garden and assess how incorporating an on-campus refresher of key geoscience skills into an existing field course impacts the development of students' confidence in their practical skills throughout that course.

2 A field course on campus

2.1 Previous work

We came to the notion of a field course on campus in response to local concerns, but we are far from the first to arrive at this solution to increasing field course accessibility. Several variations on the "Rock Garden" theme have been developed for teaching and outreach activities since at least the 1960s (Table 1), particularly in Canada and the USA. Many of these have been developed in a "boulder garden" style, with suites of isolated blocks used to showcase the geology of an area. Examples of the boulder garden variety include the Peter Russell Rock Garden at the University of Waterloo, Canada, which opened in 1982 (University of Waterloo, 2021), and the Geology Garden, University College Cork, Ireland (University College Cork, 2021). Boulder gardens have also been developed to preserve and showcase the regional geology of sites recognised for their important heritage, such as the Kielce region of Poland (Górska-Zabielska, 2021) and The Rock Garden "Geologist Juan Paricio" from the Maestrazgo Geopark in Spain (Moliner and Mampel, 2019).

There are also several examples of campus-based geological teaching resources that focus on field skills training. For example, Dillon et al. (2000) describe the "Geologic Rock Garden" at the University of Western Ontario, Canada, which has a geological mapping component. Calderone et al. (2003) describe "GeoScape: an instructional rock garden" at Glendale Community College, USA, that uses a combination of coloured gravels and larger boulders to make an artificial mapping area. One of the most extensive and perhaps longest running examples is the Central Michigan University's "CMUland" or "Campus Geological Area". Started in the 1960s as a suite of erratic boulders, this resource has been reshaped to form a fairly complex geological mapping exercise with blocks that emulate natural outcrops (Benison, 2005; Matty, 2006).

Waldron et al. (2016) discussed recent developments at "The Geoscience Garden" at the University of Alberta, Canada, which is probably the development most similar to Ghent University's Rock Garden. The University of Alberta Geoscience Garden includes large blocks dug into the ground to create an artificial and semi-realistic geological mapping area across campus and also includes an outreach component Table 1. Comparative table of published "Rock Gardens" from around the world.

Name	Institution	Country	Date begun	Primary purpose	Boulder garden	Mapping component	References
CMUland (Campus Geological Area)	Central Michigan Uni- versity	USA	1960s	Teaching	Х	Х	Benison (2005); Matty (2006)
Peter Russell Rock Garden	University of Waterloo	Canada	1982	Outreach, teaching	Х		University of Waterloo (2021)
St Mary's Cement Rock Garden	University of Western Ontario	Canada	1992	Teaching	Х	Х	Dillon et al. (2000)
GeoScape: an instruc- tional rock garden	Glendale Community College	USA	2001	Teaching	Х	Х	Calderone et al. (2003)
California Rock Garden	University of Califor- nia, Davis	USA	2008	Outreach, teaching	Х		University of California, Davis (2021)
The Geoscience Garden	University of Alberta	Canada	2008	Teaching	Х	Х	Waldron et al. (2016)
RockWalk Park Trail	Ontario Trails	Canada	<2009*	Outreach	Х		Ontario Trails (2021)
Rock Around the Uni- versity	University of Glasgow	UK	2011	Teaching	Х	Х	Curry et al. (2020); Dempster (2012)
Fred Webb Jr. Outdoor Lab and Rock Garden	Appalachian State University	USA	<2013*	Teaching	Х		Appalachian State University (2021)
Geological Garden	University College Cork	Ireland	2013	Outreach	Х		University College Cork (2021)
The Rock Garden "Ge- ologist Juan Paricio"	Maestrazgo Geopark	Spain	2013	Outreach	Х		Moliner and Mampel (2019)
Monash Earth Sciences Garden	Monash University, Melbourne	Australia	2015	Teaching	Х		Monash University (2021)
William & Mary Geol- ogy Rock Garden	College of William & Mary	USA	2017	Teaching	Х		Baily (2017)
Geoscience Garden	University of Canterbury	New Zealand	2018	Teaching	Х	Х	Pedley (2018)
Rock Garden	Edith J. Carrier Arbore- tum	USA	2018	Outreach	Х		Elmi et al. (2020)
Geoscience Garden	State University New York	USA	2019	Teaching	Х	Х	Jacobs Wilke (2021)
The Rock Garden	Jan Kochanowski University	Poland	2019	Outreach, teaching	Х		Górska-Zabielska (2021)
The Rock Garden	Ghent University	Belgium	2021	Teaching	Х	Х	This study

* The oldest confirmed year of use.

with QR codes directing members of the public to more information about each rock (Waldron et al., 2016).

2.2 Developing the Rock Garden at Ghent University

Notably, most rock gardens, particularly those in North America, have been developed at universities with open-plan, spacious campuses (Table 1; e.g. Waldron et al., 2016). Belgium is famously rather more compact. The Ghent University Geology Department is located on Campus Sterre, slightly outside of the main urban area of the city of Ghent, and has some green space reserved to encourage the growth of habitats that support high levels of biodiversity (Ghent University, 2021). We worked with the Faculty of Sciences (FWE) and the Directie Gebouwen en Facilitair Beheer (DGFB; the university's estate management division) in order to plan artificial outcrops while also carefully considering existing utility lines, future plans for campus development, and the Campus Sterre biodiversity plan (Ghent University, 2021). We identified the key field skills that we aimed to provide more training in, notably orienteering, identifying and measuring planar features, recording spatial data in the field, and inferring geological structures from sparse outcrops (i.e. where the whole structure cannot be easily visualised in the available outcrop).

These skills coalesce in geological mapping exercises, which have long been used as holistic geological training activities (Butler, 2008). Therefore, the initial aim of the Rock Garden project was to create a geological mapping area with different mappable units ("formations") and identifiable planar surfaces, particularly bedding, that could be used to practise taking structural measurements.

Following a suite of criteria developed with the FWE and DGFB, we identified 10 areas of Campus Sterre available for the development of Rock Garden outcrop sites. We produced an idealised geological plan for the Rock Garden mapping area that was constrained by the size and distribution of the sites available. Working with a local quarry, SAGREX Quenast, and a local building stone company, Monument NV, we sourced a variety of large Belgian rocks. It was important for us that the rocks were locally sourced, in keeping with the "inland Belgian" mapping exercise feel that we were aiming for with the Rock Garden.

We dug the blocks into the ground at the 10 outcrop sites to make the sites emulate bedrock cropping out of the ground, rather than isolated erratic boulders (Fig. 1). We agree with Matty (2006) and Waldron et al. (2016) that it is important for the installation to take place under the guidance of the designing geologists to ensure that blocks are oriented as closely as possible to the planned strike and dip measurements (Fig. 1). Before teaching began, we mapped the Rock Garden outcrops and, if necessary, adjusted the blocks to make sure that the outcrops could be interpreted as a geologically plausible structure.

The completed Rock Garden comprises 6 mappable lithological units spread across 10 outcrops over an area of approximately 3.75 ha. The Rock Garden outcrops are arranged around the eastward-plunging "S8 anticline" (Fig. 2; named after the S8 building, through which its axis runs). The core of the anticline comprises sandstones, shales, and limestones of Cambrian to Carboniferous age. An angular unconformity separates the youngest of these Palaeozoic deposits from Eocene volcanics and fossiliferous sandstones. In the southern part of the Rock Garden, there is evidence of an intrusive igneous lithology discordant with the rest of the strata.

In parallel with the physical installation, we developed a "field guide" and website to support teaching and learning related to the Rock Garden. We prepared the field guide in a similar manner to that for a real-world field course, including general fieldwork resources and site-specific information. Alongside the field guide is a website (https://www. rockgarden.ugent.be, last access: 19 January 2024) that includes sections for staff, students, and members of the public. In particular, there are sections on the Rock Garden outcrops and lithologies that can be used as prompts for educators (restricted to Ghent University staff, although readers may contact the authors for access) as well as downloadable resources for mapping exercises. Each outcrop has a small wooden signpost with a QR code that links to the Rock Garden website (Fig. 3). The QR codes are primarily intended to aid learning, and the web pages related to each outcrop have directions to access the results of field tests that students might wish to perform, such as applying hydrochloric acid to the test carbonate content of the rocks. This allows students to work through the intellectual exercises of field tests without depleting the limited outcrops for future generations. The QR code web pages also link to a non-technical explanation of the Rock Garden for interested members of the public, who have free access to the campus.

2.3 Teaching with the Rock Garden

We began using the Rock Garden for teaching in the 2020-2021 academic year as a partial replacement for undergraduate field courses in order to mitigate the disadvantages of COVID-19 travel restrictions. Initial teaching activities were focused on skills, with students using isolated outcrops to identify and measure bedding planes on their first field assignment (Fig. 4). We have since used the Rock Garden as an integral part of our undergraduate geological mapping training. The Rock Garden field mapping exercise takes approximately half a day, with a further half- to full-day classroom exercise to produce a finished geological map, cross section, generalised vertical section, and "geological history". Similar to real-world geological mapping, the limited size and number of outcrops means that there is no single "correct" solution for the Rock Garden's geology, rather several plausible options. We have enjoyed discussing the possible solutions with students as well as what additional data they might want to collect to decide between their different hypotheses.

In addition to field course teaching, the palaeontology of the Rock Garden was the topic of a bachelor thesis project that provided training and experience in conducting a full field-based palaeontological research project on campus. The results of this project will be incorporated into a technical palaeontological annex to the Rock Garden teaching resources. This project demonstrates the potential of oncampus resources for holistic teaching of the methods and processes of field-based geoscience research.

3 Aims and hypotheses

The overarching goal of our study is to assess the impact of a local, accessible field skills refresher training course prior to a real-world field exercise on students. As we aim for a better understanding of how students' self-perceived confidence in their abilities (self-efficacy) changes over a module, we primarily interact with the affective domain of Bloom's taxonomy of education (Krathwhol et al., 1965), which includes aspects of values, attitudes, and emotions towards learning. There is considered to be a positive link between student self-efficacy (affective response) and realised attainment (cognitive response) for a given task (e.g. Boyle et al., 2007; Stokes and Boyle, 2009; McConnell and van Der Hoeven Kraft, 2011; Mogk and Goodwin, 2012; Wiggen and McDonnell, 2017), and geoscience teaching staff have been shown to recognise that student motivation is of primary importance in influencing learning outcomes (Markley et al., 2009). Moreover, geoscience fieldwork also seems to produce a general positive affective response in students (e.g.



Figure 1. Installation of the Rock Garden at Ghent University. (a) Rocks were delivered in coordination with Monument NV and unloaded with the help of the Ghent University DGFB. (b) Rocks were installed, under careful supervision, using both human and machine power. (c) After installation, green areas were reseeded with grass or wildflower seeds to ensure the full recovery of the green spaces.

Mogk and Goodwin, 2012; Streule and Craig, 2016; Waldron et al., 2016) as summarised neatly in the title of Boyle et al. (2007): "Fieldwork is good". Despite its acknowledged importance for students' learning experience and outcomes, however, the affective domain remains substantially understudied in the geosciences, partly because it is difficult to assess (McConnell and van Der Hoeven Kraft, 2011).

Here, our primary aim is to evaluate how students' selfefficacy changes over the duration of a field course that comprises an initial refresher component in a familiar setting, the Rock Garden, and a subsequent real-world field exercise, following a similar approach to that of Waldron et al. (2016). Our secondary aim is to understand the impact of student confidence on assessed performance. In pursuit of these aims, we evaluate three hypotheses, which are set out below. We evaluate the first two hypotheses for each field skill individually as well as for aggregated confidence across all field skills. The three hypotheses are as follows:

- Hypothesis 1: students' confidence will increase with the additional training

Our first hypothesis is that students will become more confident in applying practical field skills in a new realworld area after a short refresher exercise on the artificial Rock Garden site. We are confident that our secondyear undergraduate students know how to apply key field skills, like compass measurements, from their previous field trips, but we think that some of them lack the confidence born of familiarity when applying their skills in unfamiliar settings. A short refresher in a familiar setting should help increase their confidence when faced with a real-world challenge. We test this hypothesis by comparing students' self-reported confidence in specific skills before and after working on the Rock Garden. The null hypothesis is that there will be no significant difference in students' confidence in applying their field skills after working on the Rock Garden.

- Hypothesis 2: an artificial course will provide a greater confidence boost than a real-world exercise

Our second hypothesis is that the greatest increase in student confidence will be due to the Rock Garden exercise, before students go into a real-world field setting. We think it is likely that a short refresher of field skills using the Rock Garden will result in a greater increase in confidence than transferring those skills to the real world, as the Rock Garden has been designed as a training course and is, therefore, simpler than a real-world site. We test this hypothesis by examining how confidence scores change between the pre-course baseline and post-Rock Garden questionnaires and between the post-Rock Garden and post-course questionnaires. The null hypothesis is that there is no significant difference in the magnitude of self-efficacy change after the Rock Garden and real-world exercises.

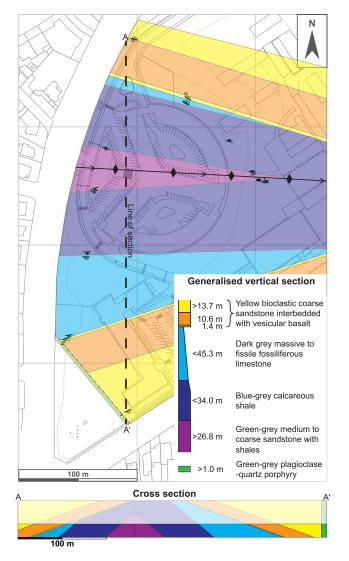


Figure 2. A geological map of the Rock Garden. The map is similar to that expected from students working on the Rock Garden, and their work includes producing annotated cross sections and generalised vertical sections alongside the main map.

- Hypothesis 3: increasing confidence increases student performance

Our third hypothesis is that students' increased confidence in their field skills will translate into better performance in the field. We test this hypothesis by comparing marks for the Geological Mapping A module for cohorts before and after the development of the Rock Garden (the pre-2020 and post-2020 cohorts, respectively). Note that marking of the module Geological Mapping A was conducted by Julie De Weirdt, Marc De Batist, and Stijn Albers. This hypothesis was developed by Thomas W. Wong Hearing and was not discussed with Julie De Weirdt, Marc De Batist, or Stijn Albers before marking was completed. The null hypothesis is that there is



Figure 3. QR codes are used on signs around the Rock Garden. These QR codes link to short videos of field tests such as applying dilute hydrochloric acid to test for carbonate content. This means that students can think about when and why to perform these field tests whilst ensuring that the Rock Garden remains standing for future generations of students.

no significant difference in attainment between the pre-2020 and post-2020 cohorts.

4 Methods

This study was conducted in accordance with the General Ethical Protocol for Scientific Research at the Faculty of Psychology and Educational Sciences (FPPW) of Ghent University and was reviewed by the FPPW Ethics Committee. For this study of the impact of the Rock Garden, we compiled and assessed two datasets. To produce the first dataset, we conducted a series of questionnaires in which students self-assessed their confidence in conducting geological field-work during their Geological Mapping A field course in the 2021–2022 academic year. We distributed identical anonymous self-assessment questionnaires (Table 2) to all students on the 2021–2022 Geological Mapping A course (n = 14). Undergraduate education at Ghent University is conducted in Dutch; therefore, the questionnaires were also conducted here.



Figure 4. Students practising using a compass clinometer on Rock Garden outcrops during their first mid-pandemic field course.

Identical questionnaires were distributed on three occasions throughout the course:

- 1. a pre-course questionnaire at the start of the course ("Pre");
- 2. a mid-course questionnaire, after students had completed their Rock Garden work ("Mid"); and
- 3. a post-course questionnaire, after students had completed their real-world fieldwork ("Post").

The questionnaires comprised a list of 10 geoscience skills that we aim to develop throughout the Geological Mapping A module. Students were asked to self-assess their confidence with respect to applying each of these skills on a five-point Likert scale (where 1 represented not at all confident and 5 represented very confident). Questionnaires were distributed and collected by Stijn Albers, and the responses were independently digitised and analysed by Thomas W. Wong Hearing The responses that we received are summarised in Table 3. In addition to this quantitative dataset, we solicited qualitative feedback on the Rock Garden from students in both the 2020–2021 and 2021–2022 cohorts after completion of their courses. These qualitative comments were reviewed in light of the quantitative data analyses.

The second dataset comprised anonymised marks from students in the Geological Mapping A (second-year) course in cohorts before the Rock Garden was built (the 2015–2016 to 2018–2019 academic years) and after the Rock Garden was built (2020–2021 to 2021–2022 academic years). This dataset includes the marks of 60 pre-Rock Garden students and 28 post-Rock Garden students (Table 4). Marks for the 2019–2020 cohort have not been included here, as COVID-19 restrictions in Belgium meant that there was no practical field component for these students; Geological Mapping A is taught in Semester 2 and had to be changed to a fully classroom-based course at short notice due to societal lock-downs. The post-Rock Garden results are split into "Rock

Garden" and "Field" components. Ongoing COVID-19 restrictions meant that a real-world "Field" component was not possible for the 2020–2021 students (n = 14), who instead were taught with a combination of Rock Garden exercises and a classroom-based virtual field course. Therefore, the post-Rock Garden "Field" data are only available for the 2021–2022 cohort (n = 14). Because of the small cohort sizes, to protect student anonymity, we have not included the raw data of this compilation here. Instead, this dataset is summarised in Table 4.

All quantitative analyses were conducted using the statistical software R (R Core Team, 2021). Welch two-sample t tests were performed using the base R "stats" package; sample sizes, t statistics, and p values are reported for each test. The small cohort sizes of the Ghent University Geology degree course, whilst being beneficial for teaching and learning, constrain the statistical power of this study and mean that the statistical analyses should be interpreted cautiously.

5 Results

In this study, we set out to test three hypotheses:

- students' confidence in their practical field skills will increase following a refresher exercise on the Rock Garden (null hypothesis: there is no significant difference in student confidence following the Rock Garden exercise);
- students will gain a greater confidence boost from the Rock Garden exercise than from a real-world field course (null hypothesis: there is no significant difference between confidence changes after Rock Garden and real-world exercises); and
- students who had a refresher exercise on the Rock Garden (post-2020 cohorts) will perform better over the whole Geological Mapping A course than students who

How confident are you at the following:	Not at all confident	2	3	4	Very confident 5
(a) locating yourself on a map					
(b) identifying and describing rocks in the field					
(c) identifying planar surfaces (e.g. bedding planes) in the field					
(d) making strike and dip measurements					
(e) plotting outcrops on a map					
(f) plotting strike and dip measurements on a map					
(g) making a complete geological map					
(h) making a cross section from a geological map					
(i) making a generalised vertical section from a geological map					
(j) conducting geological fieldwork independently					
Any additional comments:					

Table 2. The questionnaire that we used to evaluate students' self-assessment of their confidence before Rock Garden training, after Rock Garden training, and after their real-world fieldwork. Note that this is an English translation of the original Dutch questionnaire.

took the module before the Rock Garden was developed (pre-2020 cohorts) (null hypothesis: there is no significant difference in attainment between pre-2020 and post-2020 cohorts).

The first two hypotheses can be addressed with the questionnaire dataset, whereas the third hypothesis can be tested using a dataset of the students' marks.

The results of the questionnaires are summarised in Table 3 and Figs. 5 and 6, and the results of Welch two-sample *t* tests comparing student confidence before, during, and after their course are presented in Table 5. We received questionnaire responses from the whole 2021–2022 Geological Mapping A cohort for the first two ("Pre" and "Mid") questionnaires (n = 14) as well as from all but one of the students for the final ("Post") questionnaire (n = 13). In the first questionnaire, one student did not answer question (d) "making strike and dip measurements" and one student did not answer question (g) "completing a complete geological map".

Mean student confidence in all skills questioned increased over the duration of the course (Table 3, Fig. 5) and, with the exception of (a) locating yourself on a map and (j) conducting independent fieldwork, mean student confidence increased after both the Rock Garden and real-world components of the field course (Fig. 6). Comparing the pre- and post-course questionnaires, i.e. over the whole course, student confidence improved for all skills (at the 95% significance level) except (a) locating yourself on a map and (h) constructing cross sections (Table 5). There was no significant increase in student confidence with respect to these two skills across any steps in the Geological Mapping A module. Considering only the Rock Garden part of the course, students' confidence increased significantly at the 95% level for 6 of the 10 questions (d–g and i–j) and for an aggregate of all confidence scores following the Rock Garden exercise (Table 5). Therefore, we can reject the null hypothesis at the 95% significance level for hypothesis 1 and suggest that the students' confidence in their field skills increases from a short refresher exercise on the on-campus Rock Garden. However, this is not a uniform nor uniformly significant increase, and it is instructive to consider which skills did or did not receive a significant confidence increase following the Rock Garden exercise.

Aggregating scores across all questions, student confidence increased significantly ($p \ll 0.001$) after both the Rock Garden and real-world exercises (Table 5). This is not particularly surprising, as we would hope and expect that students gain confidence from practising their skills; however, it is instructive to examine the differences in response between specific skills.

Student confidence in (a) locating yourself on a map, (b) lithology identification, and (c) identifying planar surfaces increased more following the real-world exercise than following the Rock Garden exercise (Table 3, Fig. 6). However, only (b) lithology identification and (c) identifying planar surfaces showed no statistically significant increase in confidence after the Rock Garden exercise (b, lithology identification: t(22.29) = -0.71, p = 0.49; c, planar surfaces: t(26.00) = 0.92, p = 0.36), but they did show a significant confidence increase after the real-world exercise (b, lithology identification: t(22.73) = -2.16, p = 0.04; c, planar surfaces: t(17.41) = -3.45, p < 0.01; Table 5). In all other

Table 3. Summary of results of the questionnaires (Table 2); see also Figs. 5 and 6.

Question	Questionnaire	N ^a	Median ^b	Mean ^b	Standard deviation
(a) locating yourself on a map	Before Rock Garden (Pre)	14	4.0	3.9	1.4
	After Rock Garden (Mid)	14	4.0	3.9	1.3
	After real-world course (Post)	13	5.0	4.5	0.8
(b) identifying and describing rocks in the field	Before Rock Garden (Pre)	14	3.0	2.9	0.6
	After Rock Garden (Mid)	14	3.0	3.1	0.9
	After real-world course (Post)	13	4.0	3.8	0.6
(c) identifying planar surfaces in the field	Before Rock Garden (Pre)	14	3.0	2.5	1.0
	After Rock Garden (Mid)	14	3.0	2.9	1.0
	After real-world course (Post)	13	4.0	3.9	0.4
(d) making strike and dip measurements	Before Rock Garden (Pre)	13	3.0	3.1	1.3
	After Rock Garden (Mid)	14	4.0	4.1	0.8
	After real-world course (Post)	13	4.0	4.3	0.6
(e) plotting outcrops on a map	Before Rock Garden (Pre)	14	3.0	2.5	1.0
	After Rock Garden (Mid)	14	4.0	3.5	0.
	After real-world course (Post)	13	4.0	4.1	0.0
(f) plotting strike and dip measurements on a map	Before Rock Garden (Pre)	14	3.0	2.6	1.
	After Rock Garden (Mid)	14	4.0	3.9	0.1
	After real-world course (Post)	13	4.0	4.2	0.2
(g) making a complete geological map	Before Rock Garden (Pre)	13	2.0	2.2	0.9
	After Rock Garden (Mid)	14	3.5	3.4	0.9
	After real-world course (Post)	ost) 13 4.0	3.8	0.7	
(h) making a cross section from a geological map	Before Rock Garden (Pre)	14	3.0	3.2	0.
	After Rock Garden (Mid)	14	3.5	3.6	1.2
	After real-world course (Post)	13	4.0	3.7	0.0
(i) making a generalised vertical section from a geological map	Before Rock Garden (Pre)	14	3.0	2.9	0.2
	After Rock Garden (Mid)	14	4.0	3.8	0.2
	After real-world course (Post)	13	4.0	4.2	0.
(j) conducting geological fieldwork independently	Before Rock Garden (Pre)	14	2.5	2.5	1.
	After Rock Garden (Mid)	14	3.0	3.3	0.3
	After real-world course (Post)	13	4.0	3.3	1.0
all questions	Before Rock Garden (Pre)	138	3.0	2.8	1.
	After Rock Garden (Mid)	140	4.0	3.5	1.0
	After real-world course (Post)	130	4.0	4.0	0.2

^a One student did not complete the final questionnaire; in the first questionnaire, one student did not answer question (d) and another student did not answer question (g). ^b Median and mean values are calculated from questionnaire responses with a range of 1–5.

skills, there was a greater increase in confidence (stronger self-efficacy response) after the Rock Garden exercise than after the real-world exercise. The highest confidence in all areas was achieved after the full course, including the real-world exercise (Fig. 5). This includes (d) making and (f) plotting strike and dip measurements, where there was a significant increase in confidence following the Rock Garden exercise (d, making measurements: t(19.64) = -2.63, p = 0.02; f, plotting measurements: t(21.56) = -3.58, p < 0.01) but an insignificant increase in confidence following the real-world exercise (d, making measurements: t(23.60) = -0.79, p = 0.44; f, plotting measurements: t(24.67) = -1.14, p = 0.27; Table 5). Therefore, we can also reject the null hypothesis at the 95% significance level for hypothesis 2 and suggest that students gain more confidence in their field skills following

the on-campus Rock Garden exercise than the real-world exercise, although there is variation in the confidence boost for different skills at each interval.

The student marks dataset is summarised in Table 4 and Fig. 7, and the results of Welch two-sample *t* tests comparing pre- and post-Rock Garden marks are presented in Table 6. Marks for the field components of the course (Table 4, Fig. 7) are slightly higher for post-Rock Garden cohorts ("Field" mean = 14.71, SD = 1.82, where SD denotes standard deviation; "Rock Garden" mean = 15.14, SD = 1.92; "Field + Rock Garden" mean = 15.00, SD = 3.64) than for the pre-Rock Garden cohorts ("Field" mean = 14.48, SD = 1.70). Following Welch two-sample *t* tests, there are no significant differences at the 95 % confidence interval between the pre-Rock Garden and post-Rock Garden marks for

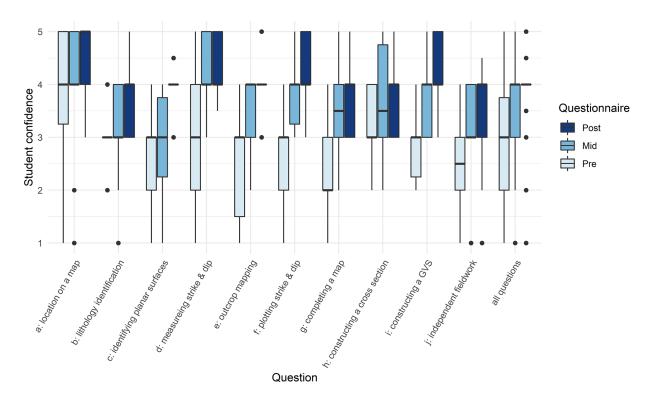


Figure 5. Results of the student confidence self-assessment questionnaires. "Pre": first questionnaire, before the Rock Garden exercise; "Mid": second questionnaire, after the Rock Garden exercise; "Post": third questionnaire, after the real-world field course. In the first ("Pre") questionnaire, one student did not answer question (d) and one student did not answer question (g); one student did not return the final ("Post") questionnaire; otherwise, all questions were answered. See Table 2 for the questions and Table 3 for a quantitative summary of the data in this plot. GVS: generalised vertical section. The "all questions" category includes all question responses.

any of the components of the course (Table 6). Therefore, we must accept the null hypothesis for hypothesis 3: a refresher exercise on the Rock Garden that does increase student confidence in their field skills does not significantly improve student marks across the whole course.

6 Discussion

We developed the Rock Garden as a field course on campus with the overall aims of increasing the accessibility of geoscience field skills training for current and future students and, consequently, increasing our students' confidence in applying their skills in the real world. Our preliminary results presented here suggest that incorporating the Rock Garden into geological field skills teaching through the Geological Mapping A module has delivered a positive affective response in our students, supporting previous research findings on the use of on-campus field skills training resources (e.g. Benison, 2005; Waldron et al., 2016). The small sample size of our study means that statistical results should be interpreted cautiously, but our initial results are promising and suggest that the use of artificial geological training resources is a potentially important teaching innovation and that there is wide scope for further research in this area.

Our experience using the Rock Garden for teaching is that students take well to both the letter and the spirit of the artificial exercises. Indeed, it was particularly gratifying to see that students were still enthusiastic about practical fieldwork following pandemic travel restrictions, a sentiment encapsulated by one student who wrote the following (translated from Dutch):

Personally, I thought it was a very cool experience. Perhaps it also had to do with the fact that we were finally allowed to do an on-campus activity with other fellow students, after a year of little fieldwork and social contacts.

Addressing our first and second hypotheses, (1) students' confidence increased significantly in 6 of the 10 skills and across an aggregate of all skills (Table 5) and (2) students' confidence increased more from the Rock Garden exercise than from the real-world exercise in all but three skills. Therefore, we could reject the null models for hypotheses 1 and 2. We also think that students carry their increased confidence obtained from the Rock Garden exercise through to real-world fieldwork, as there is a second increase, never a decline, in skills confidence following the real-world exercise (Fig. 6). This is also reflected in qualitative feedback

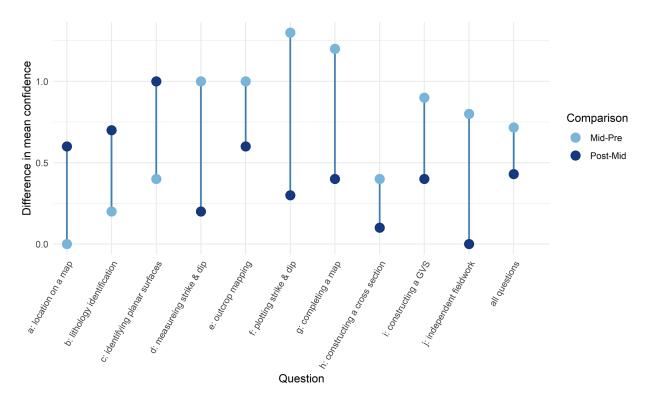


Figure 6. Difference in student confidence between the mid- and pre-course questionnaires and between the post- and mid-course questionnaires. For questions (a), (b), and (c), the greatest increase in confidence came from the real-world field course. The greatest increase in confidence for questions (d) to (j) came from the Rock Garden field course.

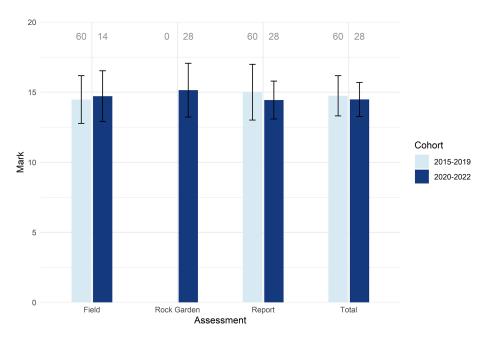


Figure 7. Comparison of mean marks from the Geological Mapping A field course for 2015–2019 (before the Rock Garden) and 2020–2022 (the first 2 years using the Rock Garden). Numbers above each column are the number of individual marks included in each bar. Error bars represent 1 standard deviation.

 Table 4. Summary statistics of the student marks dataset.

Year ^a	2015-2019	2020-2022
Field		
Ν	60	14
Mean	14.48	14.71
SD	1.70	1.82
Rock C	Barden ^b	
Ν	0	28
Mean	NA	15.14
SD	NA	1.92
Field +	Rock Garden	;
Ν	60	42
Mean	14.48	15.00
SD	1.70	3.64
Report		
Ν	60	28
Mean	15	14.44
SD	1.99	1.35
Total		
Ν	60	28
Mean	14.74	14.48
SD	0.99	0.68

^a 2015–2019: pre-Rock Garden; 2020–2022: post-Rock Garden; the 2019–2020 cohort is not included (see text for details). ^b The Rock Garden was first used in teaching in 2020, so there are no marks from the Rock Garden for 2015–2019 (NA: not applicable). ^c The 2020–2022 "Field + Rock Garden" marks comprise 28 Rock Garden marks (2020–2021 and 2021–2022) and 14 Field marks (2021–2022 only).

including from a student who wrote (translated from Dutch) that they were

convinced that before the real mapping [exercise] in the Hoyoux Valley starts it is useful to have already done a "simpler" exercise with fewer outcrops.

Overall, our findings from the first two hypotheses support previous research on students' affective response to an artificial field training resource. Benison (2005) and Waldron et al. (2016) examined the student experience of incorporating the Central Michigan University Campus Geological Area, or "CMUland", and the University of Alberta Geoscience Garden into geological field teaching, respectively. The results obtained by Benison (2005) showed that students found that the CMUland exercise improved their understanding of general concepts covered in the "Earth History" module as well as improving specific field skills, like rock and fossil identification, and general skills, like teamwork. Using a list of five specific field skills along with an assessment of overall preparedness, Waldron et al. (2016, their Fig. 8) asked student cohorts "how useful was [module] EAS 233 in preparing you for the following aspects of [the subsequent module] EAS 234?" both before and after the Geoscience Garden was incorporated into teaching. They found that students felt that module EAS 233 was better preparation for the subsequent field module EAS 234 when it included the Geoscience Garden exercise. As well as an overall positive response, Waldron et al. (2016) reported positive skews in specific field skills following use of the Geoscience Garden.

Whilst our results echo the broadly positive affective response of an on-campus field resource on student learning found by previous researchers (Benison, 2005; Waldron et al., 2016), the aggregated results mask some complexity and variation between different field skills. Four field skills (a, location on a map; b, lithology identification; c, identifying planar surfaces; and h, constructing cross sections) showed a qualitative but insignificant increase in confidence following the Rock Garden exercise (Table 5), while three of those (a, location on a map; b, lithology identification; and c, identifying planar surfaces) showed a greater increase in confidence from the real-world exercise (Fig. 6). It is instructive to consider these four skills in more detail here.

Two of these skill areas showed no significant increase in confidence across the whole course: (a) locating yourself on a map and (h) constructing cross sections (Table 5). Student confidence in (a) locating yourself on a map started from a high baseline (mean = 3.9, SD = 1.4; Table 3); this may explain the statistically insignificant increase in confidence that reflects a shortening lower tail of the distribution in the "Mid" questionnaire. Similarly, student confidence in (h) constructing cross sections started from a higher-thanaverage baseline confidence (mean = 3.2, SD = 0.7; Table 3) and, thus, had a smaller potential for increase than other skills. Nevertheless, there was only a modest increase in confidence at constructing cross sections over the whole course ("Post" mean = 3.7, SD = 0.6; Table 3), perhaps indicating that we have more work to do in developing students' confidence and understanding with respect to constructing geological cross sections through this or other courses. Interestingly, Waldron et al. (2016, p. 227) also found that students who worked on their Geoscience Garden thought "they could have been more prepared in the skills of making a geologic [sic] cross-section". This perhaps points to a broader challenge and area for further research in geoscience teaching of how to better develop practical skills in constructing geological cross sections.

The two other skill areas that show no significant increase in confidence after the Rock Garden exercise, (b) identifying lithologies in the field and (c) identifying planar surfaces, do show statistically significant increases following the realworld exercise (Table 5). We think that this is due to the contrast between the Rock Garden's limited range of lithologies, which can in any case be readily differentiated, and the

Question	Pre-course vs. mid-course			Mid-course vs. post-course			Pre-course vs. post-course		
	t statistic	Degrees of freedom	p value	t statistic	Degrees of freedom	p value	t statistic	Degrees of freedom	p value
a	-0.14	25.92	0.89	-1.28	21.21	0.21	-1.40	20.53	0.18
b	-0.71	22.29	0.49	-2.16	22.73	0.04	-3.66	24.75	$1.2 imes 10^{-3}$
с	-0.92	26.00	0.36	-3.45	17.41	3.0×10^{-3}	-4.68	17.48	$2.0 imes 10^{-4}$
d	-2.63	19.64	0.02	-0.79	23.60	0.44	-3.33	16.51	4.1×10^{-3}
e	-2.94	24.04	0.01	-2.14	24.79	0.04	-4.85	22.08	7.5×10^{-5}
f	-3.58	21.56	1.7×10^{-3}	-1.14	24.67	0.27	-4.36	22.24	$2.5 imes 10^{-4}$
g	-3.42	24.95	2.2×10^{-3}	-1.56	23.88	0.13	-5.39	22.48	1.9×10^{-5}
h	-0.99	21.37	0.33	-0.23	20.28	0.82	-1.72	24.97	0.10
i	-3.61	25.93	$1.3 imes 10^{-3}$	-1.27	23.94	0.22	-4.56	23.39	1.3×10^{-4}
j	-2.15	24.20	0.04	-0.17	23.50	0.86	-2.11	24.99	0.04
all	-5.82	272.82	$1.7 imes 10^{-8}$	-4.09	258.10	$5.8 imes 10^{-5}$	-10.22	244.56	1.2×10^{-20}

Table 5. Results of Welch two-sample t tests on the questionnaire responses, comparing pre-, mid-, and post-course responses.

Table 6. Results of the Welch two-sample t tests between the pre-Rock Garden (2015–2019) and post-Rock Garden (2020–2022) marks. Pre- and post-Rock Garden marks are not significantly different for any of components of the Geological Mapping A course.

2015–2019 dataset 2020–2022 dataset	Field Field	Field Rock Garden	Field Field + Rock Garden	Report Report	Total Total
t statistic	-0.45	-1.57	-1.44	1.55	0.89
Degrees of freedom	18.72	47.57	82.89	74.23	61.75
<i>p</i> value	0.66	0.12	0.12	0.12	0.38

greater variety and complexity of lithologies encountered in the real-world setting, meaning that students get more practice, and therefore confidence, in lithology identification in the real-world exercise. Similarly, the planar surfaces of the Rock Garden are readily identifiable and may not provide as substantial a training experience as the planar features found in the real-world setting. Consequently, we think that realworld and artificial field exercises offer different opportunities for skills training and should be considered to be complementary, rather than competing, exercises.

Our results regarding student self-efficacy qualitatively support the findings of previous work using campus-based geoscience field training resources in that students find such resources helpful training in general and that this training is beneficial for subsequent fieldwork (Benison, 2005; Waldron et al., 2016). Our work provides some additional nuance to this topic, pointing to field-skill-specific variation in the timing of self-efficacy gains throughout the learning experience; some skills may see a stronger response from the on-campus exercise. We are wary of taking our discussion on this point too far, given the small cohort sizes in our study, but we would like to see future work more fully test this variation with respect to how, when, and where specific field skills may be best developed.

Addressing our third hypothesis, there was no significant difference in students' performance in Geological Mapping A between the pre- (2015–2019) and post- (2020-2022) Rock Garden cohorts (Table 6, Fig. 7). So far, we do not have evidence that increasing students' confidence in their field skills has delivered an increase in field geology performance; therefore, we accepted the null model for hypothesis 3. Whilst there was a very slight increase in marks for the field component of Geological Mapping A, this was statistically insignificant (p = 0.66 for "Field – Field"; p = 0.12for "Field – Field + Rock Garden"), and there was a similarmagnitude decrease in performance in the report part of the course over the same time. It remains to be seen whether future cohorts whose field education is less disrupted will see an improvement in course marks from the development of the Rock Garden.

We would like to note, however, that our results are consistent with those of Lundmark et al. (2020), who showed that, although the use of a digital fieldwork tool delivered a substantial increase in self-efficacy, there was no concomitant increase in assessed performance in the field. This result is the converse of previous studies and broader theory in which impacts on the affective and cognitive domains are closely linked (e.g. Mogk and Goodwin, 2012). There are a number of possible confounding factors, at least in our study, that make this a difficult problem to address, including the subjectivity of marking performance in the field and changes in field conditions from year to year. We make no conclusions on this point, but we do suggest that the link between affective and cognitive responses to field teaching innovations deserves further investigation.

The utility of the Rock Garden notwithstanding, we do not consider it to be a substitute for our established field courses. Rather, the Rock Garden is complementary and can be employed for introductory and refresher field skills training, increasing students' confidence applying their skills in subsequent real-world field exercises. Students can then make the most of their time on real-world exercises, applying their skills with confidence to ask and answer more searching questions regarding the geological settings that they are working in.

7 Future developments of the Rock Garden

The Rock Garden and associated resources were completed in early 2021. Although presently limited by spatial constraints, the established geological structure means that we are in a good position to add new outcrops if and when additional campus space becomes available. This development at Ghent University shows that the "field course on campus" model can be adapted successfully to institutions with tighter spatial constraints and that it can be implemented with minimal intrusion on other planned developments. The initial aim was to provide a local, accessible, venue for teaching and practising key geological field skills. However, there is broader potential for training in field-based project methodologies, such as experimental design, fieldwork and data collection, and laboratory analysis and interpretation. We do not consider the Rock Garden an ideal setting for such a project, but it does provide a local and accessible setting for fieldbased studies in petrology and/or palaeontology. With further development, the Rock Garden could be a suitable venue for routine field-based project training within our degree programmes that is robust to accessibility concerns.

The local and more controlled environment of the oncampus Rock Garden is a way to reduce accessibility barriers to teaching field geology. The area of Campus Sterre is more physically and financially accessible than many realworld field localities, and field hazards can be carefully managed so that expensive field safety gear (e.g. good boots) is not required for an introduction to geological fieldwork. This makes it possible to introduce prospective and new students to fieldwork when the various barriers may previously have been very difficult to navigate. The Rock Garden creates the potential to introduce pre-university students to some of the practical aspects of field geology, helping to shed some light on what practical geology fieldwork can be like. As at many universities, we run on-campus experience days for local school pupils; thus, using the Rock Garden, we can reduce some of the barriers to the first steps of gaining practical experience of field geology even before students enrol for university degrees.

Campus Sterre, where the Rock Garden outcrops are now prominent features on the southern part of campus, is open to members of the public on foot or bicycle and is used by local people for running and walking. The QR codes associated with each Rock Garden outcrop (Fig. 3) are primarily intended as teaching aids, but the web pages for each QR code link to the main public pages of the Rock Garden website where interested members of the public can learn more about the project, the importance of fieldwork in geoscience, and the geology of the Rock Garden. We are in the early stages of planning a "geodiversity path" that can build on the current Rock Garden and showcase aspects of Belgian geology. We hope that this geodiversity path will complement the "biodiversity path" that already exists on Campus Sterre and highlights the diversity of floral and fungal habitats on campus (Ghent University, 2021).

8 Conclusions

Field skills training is an important part of a geological education, and accessibility concerns should not present insurmountable barriers to gaining that education (e.g. Abeyta et al., 2021; Giles et al., 2020; Greene et al., 2021; Lawrence and Dowey, 2022; Tucker et al., 2022). Although many geoscience graduates will have careers that never require practical application of the field skills typically developed in an undergraduate degree, anyone working in the geosciences generally and geology in particular will interact with data acquired from fieldwork. It is important for people working with field data to have an understanding of the practicalities involved with field data collection. A campus-based resource like the Rock Garden provides one method to mitigate accessibility issues and to improve the student experience by increasing field skills training and development opportunities.

The Rock Garden that we have constructed works for our situation at Campus Sterre, Ghent University. We had the opportunity to develop several small areas of campus, and we have been able to show that an interesting and quite complex geological problem can be constructed with a relatively small number of relatively small sites. This type of training is useful for students who may need to work in or with data from outcrop-sparse regions such as inland Belgium. The exact model that we have developed at Campus Sterre will not work for all campuses at all universities, but we have shown that such activities can be developed within a modest and heavily used space. Students positively engage with both the spirit and the letter of artificial geological training activities, and these activities help students to develop and maintain confidence in applying their practical skills in real-world field exercises. Artificial field courses are not a panacea. however, and there are some skills that are better trained in a real-world field setting. An artificial field course like the Rock Garden is complementary to existing real-world field courses and can make geoscience field skills education more robust to global shocks like the COVID-19 pandemic by facilitating field teaching locally.

Data availability. All data used in this study are presented in the paper in aggregate form to preserve student confidentiality.

Author contributions. TWWH, MDB, SD, JDW, and SA conceived and developed the initial idea. TWWH and SD organised and supervised installation of the Rock Garden. MDB, SA, and JDW led teaching work with the Rock Garden. TWWH led the write-up, with contributions and revisions from all authors.

Competing interests. The contact author has declared that none of the authors has any competing interests.

Ethical statement. This study was conducted in accordance with the General Ethical Protocol for Scientific Research at the Faculty of Psychology and Education Sciences (FPPW) of Ghent University and received an ethics waiver from the FPPW Ethics Committee.

Disclaimer. Publisher's note: Copernicus Publications remains neutral with regard to jurisdictional claims made in the text, published maps, institutional affiliations, or any other geographical representation in this paper. While Copernicus Publications makes every effort to include appropriate place names, the final responsibility lies with the authors.

Acknowledgements. We are grateful to the Ghent University Directie Gebouwen en Facilitair Beheer (DGFB) for practical assistance preparing the ground and installing the Rock Garden. We are grateful to SAGREX Quenast for supplying blocks of the Quenast intrusion and to Monument NV for supplying the other blocks. We are grateful to editor John Hillier and to reviewers Heather Sangster, John Waldron, and Alison Stokes for their thoughtful and constructive suggestions that greatly improved this manuscript.

Financial support. This research has been supported by the Universiteit Gent (Faculty of Sciences Active Learning Fund 2020-5). Thomas W. Wong Hearing was supported by BOF Postdoctoral Fellowship 01P12419.

Review statement. This paper was edited by John K. Hillier and reviewed by John Waldron, Heather Sangster, and Alison Stokes.

References

- Abeyta, A., Fernandes, A. M., Mahon, R. C., and Swanson, T. E.: The True Cost of Field Education is a Barrier to Diversifying Geosciences, EarthArXiv [preprint], https://doi.org/10.31223/X5BG70, 2021.
- Anadu, J., Ali, H., and Jackson, C.: Ten Steps to Protect BIPOC Scholars in the Field, Eos, 101, https://doi.org/10.1029/2020EO150525, 2020.
- Appalachian State University: Fred Webb Jr. Outdoor Lab and Rock Garden, https://earth.appstate.edu/facilities/rock-garden, last access: 1 October 2021.

- Baily, C.: How Our Garden Grows: The William & Mary Geology Rock Garden, https://wmblogs.wm.edu/cmbail/ garden-grows-william-mary-geology-rock-garden/ (last access: 19 January 2024), 2017.
- Benison, K. C.: Artificial Outcrops Give Real Experience in Interpreting a Geologic History: The CMUland Group Project for Historical Geology Courses, Journal of Geoscience Education, 53, 501–507, https://doi.org/10.5408/1089-9995-53.5.501, 2005.
- Bond, C. E. and Cawood, A. J.: A role for virtual outcrop models in blended learning – improved 3D thinking and positive perceptions of learning, Geosci. Commun., 4, 233–244, https://doi.org/10.5194/gc-4-233-2021, 2021.
- Boyle, A., Maguire, S., Martin, A., Milsom, C., Nash, R., Rawlinson, S., Turner, A., Wurthmann, S., and Conchie, S.: Fieldwork is Good: the Student Perception and the Affective Domain, J. Geogr. Higher Educ., 31, 299–317, https://doi.org/10.1080/03098260601063628, 2007.
- Butler, R.: Teaching Geoscience through Fieldwork, Higher Education Academy, 56 pp., ISBN 18410214588, 2008.
- Calderone, G. J., Thompson, J. R., Johnson, W. M., Kadel, S. D., Nelson, P. J., Hall-Wallace, M., and Butler, R. F.: GeoScape: An Instructional Rock Garden for Inquiry-Based Cooperative Learning Exercises in Introductory Geology Courses, Journal of Geoscience Education, 51, 171–176, https://doi.org/10.5408/1089-9995-51.2.171, 2003.
- Chiarella, D. and Vurro, G.: Fieldwork and disability: an overview for an inclusive experience, Geol. Mag., 157, 1933–1938, https://doi.org/10.1017/S0016756820000928, 2020.
- Cox, R., Hope, J., Jenkins, K., and Ray, C.: Care and the academy: Navigating fieldwork, funding and care responsibilities, Area, in press, https://doi.org/10.1111/area.12909, 2024.
- Curry, G., Dempster, T., and Persano, C.: Rock Around the University transplanted rock exposures for on-campus geoscience field skills training, EGU General Assembly 2020, Online, 4–8 May 2020, EGU2020-3746, https://doi.org/10.5194/egusphere-egu2020-3746, 2020.
- Demery, A.-J. C. and Pipkin, M. A.: Safe fieldwork strategies for at-risk individuals, their supervisors and institutions, Nat. Ecol. Evol., 5, 5–9, https://doi.org/10.1038/s41559-020-01328-5, 2021.
- Dempster, T.: Rock Around the University, https://www.gla.ac. uk/schools/ges/community/rockaround/ (last access: 19 January 2024), 2012.
- Dillon, D. L., Hicock, S. R., Secco, R. A., and Tsujita, C. J.: A Geologic Rock Garden as an Artificial Mapping Area for Teaching and Outreach, Journal of Geoscience Education, 48, 24–29, https://doi.org/10.5408/1089-9995-48.1.24, 2000.
- Elmi, C., Simal, A. G., and Winchester, G. P.: Developing a Rock Garden at Edith J. Carrier Arboretum, Harrisonburg VA (U.S.A.) as a Resource for Promoting Geotourism, Geosciences, 10, 415, https://doi.org/10.3390/geosciences10100415, 2020.
- Ghent University: Biodiversiteitspad op Campus Sterre, https: //www.ugent.be/we/nl/diensten/biodiversiteit/overzicht.htm, last access: 4 October 2021.
- Giles, S., Jackson, C., and Stephen, N.: Barriers to fieldwork in undergraduate geoscience degrees, Nature Reviews Earth & Envi-

ronment, 1, 77-78, https://doi.org/10.1038/s43017-020-0022-5, 2020.

- Górska-Zabielska, M.: The Rock Garden of the Institute of Geography and Environmental Sciences, Jan Kochanowski University
 A New Geo-Site in Kielce, Central Poland, Geosciences, 11, 113, https://doi.org/10.3390/geosciences11030113, 2021.
- Greene, S. E., Antell, G. S., Atterby, J., Bhatia, R., Dunne, E. M., Giles, S., Groh, S. S., Hanson, E. M., Hilton, J., Knight, H., Kraftl, P., Morgan, E., Rhodes, I., Rockey, F. G. T., Singh, S., Stevenson, C. T., Sun, S., Warren, B. A., Wheeley, J. R., and Yamoah, K. A.: Safety and Belonging in the Field: A Checklist for Educators, EarthArXiv [preprint], https://doi.org/10.31223/X53P6H, 2021.
- Gregory, D. D., Tomes, H. E., Panasiuk, S. L., and Andersen, A. J.: Building an online field course using digital and physical tools including VR field sites and virtual core logging, Journal of Geoscience Education, 70, 85–100, https://doi.org/10.1080/10899995.2021.1946361, 2022.
- Jacobs Wilke, A.: SUNY Potsdam Installs New Geoscience Garden, https://www.potsdam.edu/news/ suny-potsdam-installs-new-geoscience-garden, last access: 1 October 2021.
- Klyce, A. and Ryker, K.: What does a degree in geology actually mean? A systematic evaluation of courses required to earn a bachelor of science in geology in the United States, Journal of Geoscience Education, 71, 3–19, https://doi.org/10.1080/10899995.2022.2076201, 2022.
- Krathwhol, D. R., Bloom, B. S., and Masia, B. B.: Taxonomy of Educational Objectives, Handbook II: Affective Domain, Longman, London, ISBN 0582323878, 1965.
- Lawrence, A. and Dowey, N.: Six simple steps towards making GEES fieldwork more accessible and inclusive, Area, 54, 52–59, https://doi.org/10.1111/area.12747, 2022.
- Lundmark, A. M., Augland, L. E., and Jørgensen, S. V.: Digital fieldwork with Fieldmove – how do digital tools influence geoscience students' learning experience in the field?, J. Geogr. Higher Educ., 44, 427–440, https://doi.org/10.1080/03098265.2020.1712685, 2020.
- Mackay, A. W. and Bishop, I. J.: Out in the field, Area, 54, 546–550, https://doi.org/10.1111/area.12823, 2022.
- Markley, C. T., Miller, H., Kneeshaw, T., and Herbert, B. E.: The Relationship Between Instructors' Conceptions of Geoscience Learning and Classroom Practice at a Research University, Journal of Geoscience Education, 57, 264–274, https://doi.org/10.5408/1.3544276, 2009.
- Matty, D. J.: Campus Landscaping By Constructing Mock Geologic Outcrops, Journal of Geoscience Education, 54, 445–451, https://doi.org/10.5408/1089-9995-54.4.445, 2006.
- McConnell, D. A. and van Der Hoeven Kraft, K. J.: Affective Domain and Student Learning in the Geosciences, Journal of Geoscience Education, 59, 106–110, https://doi.org/10.5408/1.3604828, 2011.
- Mogk, D. W. and Goodwin, C.: Learning in the field: Synthesis of research on thinking and learning in the geosciences, in: Earth and Mind II: A synthesis of research on thinking and learning in the geosciences, edited by: Kastens, K. A. and Manduca, C. A., Special Paper of the Geological Society of America, 486, 131– 163, https://doi.org/10.1130/2012.2486(24), 2012.

- Moliner, L. and Mampel, L.: The Rock Garden "Geologist Juan Paricio" (Alcorisa, Maestrazgo Geopark, Spain): An Effective Example of Geosciences Popularization, Geoheritage, 11, 1869–1878, https://doi.org/10.1007/s12371-019-00398-7, 2019.
- Monash University: Monash Earth Sciences Garden, https://www. monash.edu/science/schools/earth-atmosphere-environment/ facilities/garden, last access: 1 October 2021.
- Ontario Trails: RockWalk Park Trail, http://www.ontariotrails.on. ca/trails/view/rockwalk-park-trail, last access: 1 October 2021.
- Peace, A. L., Gabriel, J. J., and Eyles, C.: Geoscience Fieldwork in the Age of COVID-19 and Beyond: Commentary on the Development of a Virtual Geological Field Trip to Whitefish Falls, Ontario, Canada, Geosciences, 11, 489, https://doi.org/10.3390/geosciences11120489, 2021.
- Pedley, K.: Creating an Earth science garden for teaching, in: Abstract Volume: Geosciences 2018, , Napier, New Zealand, Geoscience Society of New Zealand Miscellaneous Publication 151A, edited by: Sagar, M. and Prebblem J. 215 pp., https://gsnz.org.nz/assets/Uploads/Shop/ Products/GSNZ_annual_conference/MP151_2018_Napier/ MP151A-181126-Geosciences_2018_Abstract_Volume.pdf (last access: 22 January 2024), 2018.
- Rader, E., Love, R., Reano, D., Dousay, T. A., and Wingerter, N.: Pandemic Minecrafting: an analysis of the perceptions of and lessons learned from a gamified virtual geology field camp, Geosci. Commun., 4, 475–492, https://doi.org/10.5194/gc-4-475-2021, 2021.
- R Core Team: R: A Languange and Environment for Statistical Computing, https://www.R-project.org/ (last access: 22 January 2024), 2021.
- Senger, K., Betlem, P., Grundvåg, S.-A., Horota, R. K., Buckley, S. J., Smyrak-Sikora, A., Jochmann, M. M., Birchall, T., Janocha, J., Ogata, K., Kuckero, L., Johannessen, R. M., Lecomte, I., Cohen, S. M., and Olaussen, S.: Teaching with digital geology in the high Arctic: opportunities and challenges, Geosci. Commun., 4, 399–420, https://doi.org/10.5194/gc-4-399-2021, 2021.
- Stokes, A. and Boyle, A. P.: The undergraduate geoscience fieldwork experience: Influencing factors and implications for learning, in: Field Geology Education: Historical Perspectives and Modern Approaches, vol. 461, edited by: Whitmeyer, S. J., Mogk, D. W., and Pyle, E. J., Geological Society of America, https://doi.org/10.1130/2009.2461(23), 2009.
- Stokes, A., Feig, A. D., Atchison, C. L., and Gilley, B.: Making geoscience fieldwork inclusive and accessible for students with disabilities, Geosphere, 15, 1809–1825, https://doi.org/10.1130/GES02006.1, 2019.
- Streule, M. J. and Craig, L. E.: Social Learning Theories–An Important Design Consideration for Geoscience Fieldwork, Journal of Geoscience Education, 64, 101–107, https://doi.org/10.5408/15-119.1, 2016.
- Tucker, F. and Horton, J.: "The show must go on!" Fieldwork, mental health and wellbeing in Geography, Earth and Environmental Sciences, Area, 51, 84–93, https://doi.org/10.1111/area.12437, 2019.
- Tucker, F., Waite, C., and Horton, J.: Not just muddy and not always gleeful? Thinking about the physicality of fieldwork, mental health, and marginality, Area, 54, 563–568, https://doi.org/10.1111/area.12836, 2022.

- University College Cork: Geology Garden, https://www.ucc.ie/en/ bees/outreach/geogarden/, last access: 1 October 2021.
- University of California, Davis: The California Rock Garden, https: //eps.ucdavis.edu/about/garden, last access: 1 October 2021.
- University of Waterloo: Peter Russell Rock Garden, https:// uwaterloo.ca/peter-russell-rock-garden/home, last access: 1 October 2021.
- Waldron, J. W. F., Locock, A. J., and Pujadas-Botey, A.: Building an Outdoor Classroom for Field Geology: The Geoscience Garden, Journal of Geoscience Education, 64, 215–230, https://doi.org/10.5408/15-133.1, 2016.
- Whitmeyer, S. J. and Dordevic, M.: Creating virtual geologic mapping exercises in a changing world, Geosphere, 17, 226–243, https://doi.org/10.1130/GES02308.1, 2020.
- Whitmeyer, S. J., Mogk, D. W., and Pyle, E. J.: An introduction to historical perspectives on and modern approaches to field geology education, Geological Society of America Special Paper, 461, vii–ix, https://doi.org/10.1130/2009.2461(00), 2009.
- Wiggen, J. and McDonnell, D.: Geoscience videos and their role in supporting student learning, Journal of College Science Teaching, 46, 44–50, 2017.